Public Document Pack



Mrs Annwen Morgan
Prif Weithredwr – Chief Executive
CYNGOR SIR YNYS MÔN
ISLE OF ANGLESEY COUNTY COUNCIL
Swyddfeydd y Cyngor - Council Offices
LLANGEFNI
Ynys Môn - Anglesey
LL77 7TW

Ffôn / tel (01248) 752500 Ffacs / fax (01248) 750839

RHYBUDD O GYFARFOD	NOTICE OF MEETING
PWYLLGOR CYNLLUNIO A GORCHMYNION	PLANNING AND ORDERS COMMITTEE
DYDD MERCHER, 7 HYDREF, 2020 am 1.00 o'r gloch yp	WEDNESDAY, 7 OCTOBER 2020 at 1.00 pm
CYFARFOD RHITHIOL (AR HYN O BRYD NID OES MODD I'R CYHOEDD FYNYCHU'R CYFARFOD)	VIRTUAL MEETING (AT PRESENT MEMBERS OF THE PUBLIC ARE UNABLE TO ATTEND)
SW//AAAA PW//IIAAr	en Hughes Committee Officer

AELODAU / MEMBERS

Cynghorwyr / Councillors:

John Griffith
Glyn Haynes
T LI Hughes MBE
K P Hughes
Vaughan Hughes
Richard O Jones (Is-Gadeirydd/Vice-Chair)
Eric Wyn Jones
Dafydd Roberts
Nicola Roberts (Cadeirydd/Chair)
Robin Williams

1 Sedd Wag/Vacant Seat

At present this Committee is not being webcast live. A recording of the meeting will be made available on the Council's website as soon as possible.

Agenda

Any additional information to hand following publication of reports will be verbally reported upon to the meeting.

Before a decision notice is released conditions of approval or reasons for refusal given in written reports may be subject to minor amendments to account for typographical errors.

MEMBERS OF THE PLANNING AND ORDER COMMITTEE

John Griffith
Glyn Haynes
T LI Hughes MBE
K P Hughes
Vaughan Hughes
Richard O Jones (Vice-Chair)
Eric W Jones
Dafydd Roberts
Nicola Roberts (Chair)
Robin Williams

1 Vacant Seat

Index – The Link to the Public Register is provided for each individual application as shown.

1 APOLOGIES

2 DECLARATION OF INTEREST

To receive any declaration of interest by any Member or Officer in respect of any item of business.

3 MINUTES_(Pages 1 - 8)

To submit the minutes of the previous meeting of the Planning and Orders Committee held on 2 September, 2020.

4 SITE VISITS

None convened.

5 PUBLIC SPEAKING

6 APPLICATIONS THAT WILL BE DEFERRED

None to be considered by this meeting.

At present this Committee is not being webcast live. A recording of the meeting will be made available on the Council's website as soon as possible.

7 APPLICATIONS ARISING_(Pages 9 - 26)

7.1 – 19C1231 - Cae Rhos Estate, Porthdafarch Road, Holyhead. https://ioacc.force.com/s/papplication/a1G5800000HzFxcEAF/19c1231?language=en GB

8 ECONOMIC APPLICATIONS

None to be considered by this meeting.

9 AFFORDABLE HOUSING APPLICATIONS

None to be considered by this meeting.

10 DEPARTURE APPLICATIONS

None to be considered by this meeting.

11 DEVELOPMENT PROPOSALS SUBMITTED BY COUNCILLORS AND OFFICERS

None to be considered by this meeting.

12 REMAINDER OF APPLICATIONS_(Pages 27 - 82)

12.1 – FPL/2019/217 – Craig y Don Estate & Cherry Tree Close, Benllech https://ioacc.force.com/s/papplication/a1G4H00000JsykpUAB/fpl2019217?language=en_GB

12.2 – DEM/2020/4 – former Newborough Primary School https://ioacc.force.com/s/papplication/a1G4H00000MiM6HUAV/dem20204?language=en GB

12.3 – 47C1515B – Ty'n Ffordd, Elim https://ioacc.force.com/s/papplication/a1G5800000HzhSsEAJ/47c151b?language=en GB

12.4 – FPL/2020/92– 3 Bronallt, Cambria Road, Menai Bridge <a href="https://ioacc.force.com/s/papplication/a1G4H00000MgBp6UAF/fpl202092?language="https://ioacc.force.com/s/papplication/a1G4H00000MgBp6UAF/fpl202092?language="https://ioacc.force.com/s/papplication/a1G4H00000MgBp6UAF/fpl202092?language="https://ioacc.force.com/s/papplication/a1G4H00000MgBp6UAF/fpl202092?language="https://ioacc.force.com/s/papplication/a1G4H00000MgBp6UAF/fpl202092?language="https://ioacc.force.com/s/papplication/a1G4H00000MgBp6UAF/fpl202092?language="https://ioacc.force.com/s/papplication/a1G4H00000MgBp6UAF/fpl202092?language="https://ioacc.force.com/s/papplication/a1G4H00000MgBp6UAF/fpl202092?language="https://ioacc.force.com/s/papplication/a1G4H00000MgBp6UAF/fpl202092?language="https://ioacc.force.com/s/papplication/a1G4H00000MgBp6UAF/fpl202092?language="https://ioacc.force.com/s/papplication/a1G4H00000MgBp6UAF/fpl202092?language="https://ioacc.force.com/s/papplication/a1G4H00000MgBp6UAF/fpl202092?language="https://ioacc.force.com/s/papplication/a1G4H00000MgBp6UAF/fpl202092?language="https://ioacc.force.com/s/papplication/a1G4H00000MgBp6UAF/fpl202092?language="https://ioacc.force.com/s/papplication/a1G4H00000MgBp6UAF/fpl202092?language="https://ioacc.force.com/s/papplication/a1G4H00000MgBp6UAF/fpl202092?language="https://ioacc.force.com/s/papplication/a1G4H00000MgBp6UAF/fpl202092?language="https://ioacc.force.com/s/papplication/a1G4H00000MgBp6UAF/fpl202092?language="https://ioacc.force.com/s/papplication/a1G4H00000MgBp6UAF/fpl202092?language="https://ioacc.force.com/s/papplication/a1G4H00000MgBp6UAF/fpl202092?language="https://ioacc.force.com/s/papplication/a1G4H00000MgBp6UAF/fpl202092?language="https://ioacc.force.com/s/papplication/a1G4H00000MgBp6UAF/fpl202092?language="https://ioacc.force.com/s/papplication/a1G4H00000MgBp6UAF/fpl202092?language="https://ioacc.force.com/s/papplication/a1G4H00000MgBp6UAF/fpl202092?language="https://ioacc.force.com/s/papplication/a1G4H000000MgBp6UAF/fpl202092?language="https://ioacc.force.com/s/p

12.5 – FPL/2020/45 – Talli Ho, Prys Iorweth Uchaf, Bethel, Bodorgan https://ioacc.force.com/s/papplication/a1G4H00000MJaAuUAL/fpl202045?language=en_GB

12.6 - HHP/2020/168 – Tyn Lon, Llaneilian https://ioacc.force.com/s/papplication/a1G4H00000MhclcUAJ/hhp2020168?language = en_GB

At present this Committee is not being webcast live. A recording of the meeting will be made available on the Council's website as soon as possible.

12.7 – MAO/2020/16 – Coleg Menai, Llangefni https://ioacc.force.com/s/papplication/a1G4H00000MhHkPUAV/mao202016?languag e=en GB

12.8 - FPL/2020/105 - Ffordd Tudur, Holyhead https://ioacc.force.com/s/papplication/a1G4H00000MgW2AUAV/fpl2020105?languag e=en GB

13 OTHER MATTERS

None to be considered by this meeting.

Planning and Orders Committee

Minutes of the meeting held on 2 September 2020

PRESENT: Councillor Nicola Roberts (Chair)

Councillor Richard Owain Jones (Vice-Chair)

Councillors John Griffith, Glyn Haynes, T LI Hughes MBE, K P Hughes, Vaughan Hughes, Eric Wyn Jones, Bryan Owen,

Dafydd Roberts and Robin Williams.

Councillor Richard A Dew – Portfolio Holder – Planning.

IN ATTENDANCE: Development Management Manager (NJ),

Senior Planning Officer (CR),

Development Control Engineer (Highways) (JAR),

Legal Services Manager (RJ), Committee Officer (MEH).

APOLOGIES: None

ALSO PRESENT: Local Member : Councillor Dafydd R Thomas – (application 7.1)

1 APOLOGIES

None received.

2 DECLARATION OF INTEREST

No declaration of interest received.

3 MINUTES

The minutes of the previous meeting of the Planning and Orders Committee held on 5 August, 2020 were presented and were confirmed as correct.

4 SITE VISITS

None convened.

5 PUBLIC SPEAKING

There was representation forwarded by the agent as regards to application 7.1 and was read out at this meeting of the Planning and Orders Committee.

6 APPLICATIONS THAT WILL BE DEFERRED

None were considered by this meeting of the Planning and Orders Committee.

7 APPLICATIONS ARISING

7.1 19C1231 – Outline application for the erection of 32 market dwellings and 4 affordable dwellings, construction of new vehicular and pedestrian access, provision of play area and open spaces together with full details of access and layout on land adjacent to Cae Rhos Estate, Porthdafarch Road, Holyhead

The application was presented to the Planning and Orders Committee at the request of Local Members. At the meeting on 8 January, 2020 the Committee resolved to visit the application site before determining the application. The site was visited on 22 January, 2020.

It was reported that a letter was received by Cadnant Planning, the applicant's agent. The letter was read out to the meeting as follows:-

'The proposed development is for the erection of thirty-six houses including four affordable dwellings on a site allocated for housing in the Joint Local Development Plan (JLDP). The JLDP allocation indicates that the site is actually allocated for fifty-six houses. SUDS drainage requirements, open space requirements, the need for strategic landscaping and biodiversity enhancements combined with the irregular shape of the site means that the number of houses proposed has been reduced beyond that envisaged in the JLDP. That said, the site still makes a valued contribution to housing supply whilst significantly alleviating concern about traffic impact.

There has been lengthy discussion with officers and external consultees to ensure that all aspects of this development are acceptable. However, until recently there has been an impasse and difference of opinion in terms of traffic impact. Your written report recommends refusal as things stand on the basis that "The additional traffic generated by the proposed development would add to the existing delays and congestion at the northerly end of Porthdafarch Road between the Tan yr Efail junction and Kingsland Road to the detriment of the free flow of traffic and road safety at this location". However, discussions have been ongoing with the applicant willing to work with the Council to try and resolve current road safety issues and it seems that we now have a mutually acceptable solution.

An assessment of deliverability of the site, the capacity of the road network and road safety matters would have been made by the Council in advance of its allocation in the JLDP and there were no concerns raised at that time. This is acknowledged in the planning committee report – the site was clearly deemed deliverable at the time of inclusion in the JLDP and that position was ratified by the Examination in Public. At that point, as is the case now, there would not have been any other means of accessing the site other than via Kingsland Road and Porthdafarch Road.

It is our view and that of the specialist Transport Consultants that the development is acceptable without any mitigation. The Council's own independent transport assessment concludes that given the forecast increase in traffic the proposed development would not be expected to present a serious road safety issue. However, the applicant has agreed to fund a Traffic Regulation Order and some enhancement measures to try and help improve the existing situation.

The current road safety issue arises from vehicles mounting a pavement to allow other vehicles to pass. This is a problem which your Highways Officer acknowledged the Council must look to resolve regardless of the proposed development. This application is an opportunity for the Council to secure some assistance in resolving that issue and I understand that the amended recommendation to you today now allows the developer and the Council to move forward with proposals to alleviate existing concerns. This process will be funded by the developer.

The fact that the development should be acceptable is made clear in the work the Council commissioned consultants Ove Arup to carry out and by the detailed submissions made by SCP Transport Consultants. This work confirms that there are no existing significant queues or delays along Porthdafarch Road and that there have been no accidents in the last 5 year period.

It has been demonstrated that the impact of the development will be to add no more than 1 additional vehicle every 4 minutes at the busiest hour of the day. All of the above has been agreed by Ove Arup, who were instructed by the Council to prepare an independent Transport Assessment to review the applicant's Transport Assessment. Both highway consultants do not consider that there is an overall highway safety issue linked to the proposed development.

Based on this, we do not consider that the proposed development would cause any significant increased delays or congestion at the northerly end of Porthdafarch Road between the Tan yr Efail junction and Kingsland Road or cause road safety concerns at this location. We believe that the above conclusions clearly demonstrate that the proposed development will not cause any material detriment to the highway network and that planning permission should now be approved.

We have been open to discussing alternative mitigation with the officers throughout the application and it seems now that your Highways Officer agrees that an acceptable solution has been found following consultation. Should the same solution be viewed as acceptable to you as a committee, then the application can be approved today as per the amended recommendation. "

The Development Management Manager reported that this is an outline application but includes full details of the access to the site and the design of the site. The application site is located on an allocated site (T11) within the settlement boundary of Holyhead. A Transport Assessment was commissioned to gauge the capacity of the highways network near the site. Assessments have been undertaken to gauge the effects on the amenities and these have been addressed with the reduction of the amount of dwellings on site and the increase in distance between each dwelling. She noted that the development will include 4 affordable dwellings together with a play area; an education contribution of £73,500 is required as part of the development in accordance with relevant policies.

The Officer reported that following the Transport Assessment that was commissioned the Highways Authority were proposing refusal of the application as was noted within the report. The applicant has endeavoured to resolve the issue of highway concerns and offered to contribute towards a Traffic Regulation Order in the area to prohibit parking on areas of the Porthdafarch Road to allow for safer flow of traffic, however the Highways Authority were not satisfied that this would satisfy the consultation process to secure the parking restrictions. Consultation has continued with the Highways Authority and the developer and at the last meeting of the Planning and Orders Committee the application was deferred as the applicants had offered a piece of land at Mountain View, Holyhead for parking for local residents but this did not satisfy the Highways Authority that it would be acceptable to respond to highways concerns in the area. In the meantime, a one-way system has been proposed by the applicants and they consider that it would respond to the traffic issues in the area (a map of the one-way system was shown on screen to the Members of the Planning and Orders Committee). The Highways Authority have now responded that they are satisfied in principle with the proposal for a one-way system to address the highways concerns and are now proposing approval of the application subject to a Grampian condition being imposed to ensure that no development shall commence on the site before a Traffic Regulation Order has been completed and that a one-way system and a public footpath near the site be in place. A Section 106 agreement will also be imposed on any approval of the application as regards to an affordable housing element on site and an education contribution and any costs incurred regarding the Traffic Regulation Order to be funded by the developer. The recommendation therefore is of approval of the application subject to conditions as noted above.

Councillor Trefor LI Hughes MBE, a local member said that this development at Cae Rhos, Holyhead would have a detrimental effect on the highways network in the area. This is a significant application with many concerns expressed locally as regards to the highways network in the area. He said that the roads near the proposed site are narrow and there are cars parked outside people property. He noted that a considerable amount of traffic uses Porthdafarch Road and local people walking on the pavements around this area; the McDonalds take-away unit is located across the road to the entrance to Porthdafarch Road. He said that there has been no mention within the report that there is a caravan site at the Valley of the Rocks and these vehicles use the Porthdafarch Road to enter the caravan site. Councillor Hughes expressed strongly that the highways network is insufficient to be able to accommodate further development in the area; he questioned whether the piece of land afforded by the applicants at Mountain View was to be incorporated within the application. Councillor T LI Hughes MBE said that buses

are having to mount the kerb to pass parked cars on Porthdafarch Road and he considered that this will continue if a one-way system was to be implemented. Councillor T LI Hughes MBE proposed that the application be refused.

Councillor Dafydd R Thomas, a local member said that considerable traffic uses the Porthdafarch Road and especially during the summer months. He expressed that there is a dire need for housing in Holyhead but there is an issue of traffic problems in this area. He said the piece of land at Mountain View needs to be used for parking with adequate lighting for residents of the area if the application is to be approved.

Councillor K P Hughes said that during the site visit it was evident that it was a desirable place to live but the increase in traffic in the area would have a detrimental effect on the local residents and a Traffic Regulation Order would also have an effect on residents. He expressed that he could not support such an application that would have a detrimental effect on the amenities of local residents and people who would live in the dwellings on the proposed application. Councillor K P Hughes seconded the proposal of refusal of the applicant.

Councillor John Griffith said that the one-way system proposal is going to have an effect on a considerable number of residents in the area and especially along the highways network from the McDonalds take-away unit and along Porthdafarch Road. He said that problems could entail at Kingsland Road aswell if a one-way system was to be implemented. Councillor Griffith ascertain whether consultation will take place with local residents as regards to the proposed one-way system. The Development Management Manager responded that the Highways Authority has stipulated conditions as regards to any approval of the application and one of the conditions is a Grampian condition for a public consultation as regards to the proposal of a one-way system as part of the Traffic Regulation Order; any objections would be taken into account but failure to conform a Traffic Regulation Order would entail the application not being able to take place in accordance with the proposed conditions and would need to be reconsidered by the Planning Authority.

Councillor Bryan Owen said that he would support the application subject to conditions outlined by the Officers at the meeting. He proposed that the application be approved.

Councillor Dafydd Roberts said that the map shown at this Committee shows the proposed one-way traffic system in the area and he considered that it would be an improvement for the local residents to be able to park safely on the road. He questioned whether the Highways Authority wished to comment as regards to the one-way system proposed. The Development Control Engineer (Highways) responded that the Highways Authority has been refusing the application due to concerns to the highways network in the area. He noted that the one-way system would be acceptable and noted that Arthur Street is already has a one-way traffic system and are able to park on both sides of the road; the residents of Arthur Street therefore would not be affected by this development. The Development Control Engineer (Highways) further said that there are concerns as regards to cars mounting the kerb to pass parked cars on Porthdafarch Road which is unacceptable to people walking on the pavement; a one-way system would alleviate the problem of double parking and road safety issues. The Officer said

that the Highways Authority is now recommending approval of the application subject to public consultation on the Traffic Regulation Order as regards to the one-way highways system, which should be, put in place before any development on the site.

Councillor Dafydd Roberts seconded the proposal of approval.

Following the vote it was RESOLVED to approve the application in accordance with the Officer's amended recommendation, subject to:-

- delegation to planning officer's to impose suitable planning conditions:-
 - a Grampian condition as regards to a Traffic Regulation Order (TRO) being implemented before any development of the site;
 - that a Section 106 legal agreement be imposed to secure affordable dwellings within the development and an education contribution and the developer to fund the costs of the TRO.

8 ECONOMIC APPLICATIONS

None were considered by this meeting of the Planning and Orders Committee.

9 AFFORDABLE HOUSING APPLICATIONS

None were considered by this meeting of the Planning and Orders Committee.

10 DEPARTURE APPLICATIONS

10.1 VAR/2020/43 – Application under Section 73A for the variation of condition (08) (Drainage scheme), (09) (Construction traffic management plan), (12) (Photographic record), (13) (Protected species licence) of planning permission reference 21C171 (Conversion of outbuilding into 4 dwellings) so as to allow details to be submitted after the development has commenced at Tyddyn Llywarch, Llanddaniel

The application was presented to the Planning and Orders Committee as the application is a departure from the development plan which the Local Planning Authority are minded to approve.

The Development Management Manager reported that the development is contrary to policy TAI 7 (Conversion of Traditional Buildings in the Open Countryside to Residential Use) of the Joint Local Development Plan. The conversion is for 4 open market dwellings as was approved in 2016. She said that works has commenced on the site before submission of information under the conditions stipulated in the approval of the application. However, as regards to this application the necessary information has now been received by the applicant as regards to drainage, traffic management plan, photographic record and protected species licence. It was noted that response from the Drainage Section is still awaited but the drainage system proposed is connected to the main public sewer. The protected species licence has been published by Natural Resources Wales and the Highways Department are in agreement with the traffic management plan. Whilst still awaiting response to the photographic record it is not anticipated that there

will be any reasons to object as the photographic record has been taken before works had commenced on the site. The Development Management Manager further said that as the planning permission 21C171 has been lawfully implemented and as there remains a fall-back position, the proposal is considered acceptable notwithstanding the provisions of policy TAI 7 subject to the outstanding comments from the statutory consultees.

Councillor Dafydd Roberts proposed that the application be approved and Councillor Bryan Owen seconded the proposal.

It was RESOLVED to approve the application in accordance with the Officer's recommendation subject to the conditions listed within the written report.

11 DEVELOPMENT PROPOSALS SUBMITTED BY COUNCILLORS AND OFFICERS

None were considered by this meeting of the Planning and Orders Committee.

12 REMAINDER OF APPLICATIONS

12.1 HHP/2020/114 – Full application for demolition of existing rear extension and erection of a new rear extension together with alterations and extensions at 23 Craig y Don, Amlwch

The application was presented to the Planning and Orders Committee as the application has been submitted by the local authority.

The Development Management Manager reported that the application is for the demolition of an existing rear extension and outbuildings so as to erect a new rear extension for a bedroom and bathroom. It is not considered that the amenities of the neighbouring properties will be affected and the recommendation was of approval.

Councillor Eric W Jones proposed that the application be approved and Councillor Robin Williams seconded the proposal.

It was RESOLVED to approve the application in accordance with the Officer's recommendation subject to the conditions listed within the written report.

13 OTHER MATTERS

None were considered by this meeting of the Planning and Orders Committee.

COUNCILLOR NICOLA ROBERTS CHAIR



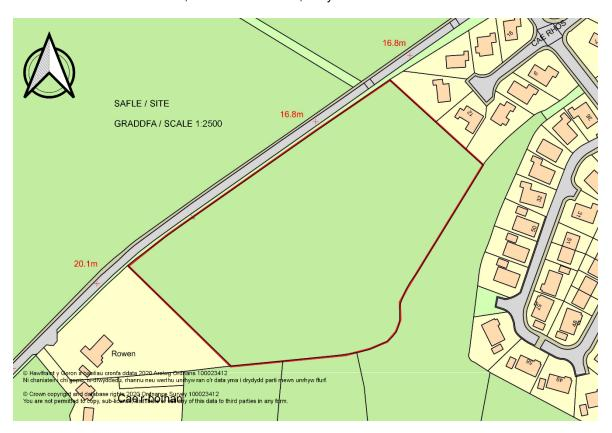
Planning Committee: 07/10/2020 **7.1**

Application Reference: 19C1231

Applicant: Mr David & Mr Tom Nevin & Mrs Barbara Earnshaw

Description: Outline application for the erection of 32 market dwellings and 4 affordable dwellings, construction of new vehicular and pedestrian access, provision of play area and open spaces together with full details of access and layout on land adjacent to

Site Address: Cae Rhos Estate, Porthdafach Road, Holyhead



Report of Head of Regulation and Economic Development Service (David Pryce Jones)

Recommendation: Permit

Reason for Reporting to Committee

The planning application has been called to the Planning Committee by Local Members.

Proposal and Site

The application site comprises 1.76 hectares of agricultural land located on the south western approach to Holyhead. The application site is situated along Porthdafarch Road which leads via Henddu Terrace and Mountain View to Kingsland Road (B4545) in proximity to junction 2 of the A55 expressway. There is an existing dry stone wall and hedgerow present along the frontage with the public highway. The south western boundary of the application site abuts the Area of Outstanding Natural Beauty "AONB". The

application site is abutted to the north east by the Cae Rhos residential estate and to the south west by a residential property (Rowen). There is a public footpaths on the opposite side of Porthdafarch Road and to the south east leading from the Cae Rhos estate.

This is an outline planning application with access and layout included for determination. The proposal is made for 36 dwellings including 4 affordable dwellings. The layout plan illustrates a T junction access with Porthdafarch Road and an internal circular access road. As part of the proposal a pavement will be provided at the frontage of the application site either side of the vehicular access with the public highway which will extend to the existing pavement footpath at the entrance to the Cae Rhos Estate.

There is an equipped play area and playing field provided in the south western corner of the development adjacent to the boundary of the AONB and the residential property (Rowen).

In terms of external materials the submitted details indicate the use of natural slate roofs and white painted render walls with white UPVC detail.

No detailed drainage plans are submitted with the planning application but the submission states that foul drainage from the development would be discharged into the public sewer which runs along Porthdafarch Road. Surface water run-off would be discharged into an existing watercourse within the application site which runs along the south eastern boundary.

This is a major planning application which has been subject to statutory pre-application discussions. In the course of determining the planning application amended plans which reduced the total number of dwellings by 2 (from 38 to 36) and also increasing the distances from the rear elevations to the rear boundaries on a number of plots. Additional highway and ecological information were also submitted as described in the main body of the report.

Following the consideration of the planning application in the September planning committee an addendum to the Transport Assessment has been submitted which proposes that a Traffic Regulation Order for a one way street requiring that vehicles are only permitted to travel in a northerly direction along Porthdafarch Road from the junction of Arthur Street to the junction with the B4545 Kingsland Road.

Key Issues

- Principle of Residential Development
- Highway Considerations and Sustainability
- Relationship with the Surroundings and the AONB
- Relationship with Adjacent Properties
- Ecology and Biodiversity Considerations

Policies

Joint Local Development Plan

Joint Local Development Plan

PS 1: Welsh Language and Culture

ISA 1: Infrastructure Provision

ISA 5: Provision of Open Space in New Housing Developments

PS 4: Sustainable Transport, Development and Accessibility

TRA 2: Parking Standards

TRA 4: Managing Transport Impacts

PS 5: Sustainable Development

PS 6: Alleviating and Adapting to the Effects of Climate Change

PCYFF 1: Development Boundaries

PCYFF 2: Development Criteria

PCYFF 3: Design and Place Shaping

PCYFF 4: Design and Landscaping

PCYFF 6: Water Conservation

TAI 1: Housing in Sub Regional Centre & Urban Service Centres

TAI 8: Appropriate Housing Mix

TAI 15: Affordable Housing Threshold & Distribution

AMG 1: AONB Management Plans

AMG 3: Protecting and Enhancing Features and Qualities that are distinctive to the local Landscape Character

AMG 5: Local Biodiversity Conservation

PS 19: Conserving and where appropriate Enhancing the Natural Environment

PS 20: Preserving and Where Appropriate Enhancing Heritage Assets

AT 4: Protection of Non Designated Archaeological Sites and their Setting

Planning Policy Wales (Edition 10 December 2018)

Technical Advice Note (TAN) 2: Planning and Affordable Housing (2006)

Technical Advice Note 5 (TAN): Nature Conservation and Planning (2009)

Technical Advice Note Wales TAN 11 Noise (1997)

Technical Advice Note (TAN) 12: Design (2016)

Technical Advice Note (TAN) 15: Development and Flood Risk (2004)

Technical Advice Note (TAN) 18: Transport (2007)

Technical Advice Note (TAN) 20: Planning and the Welsh Language (2017)

Technical Advice Note (TAN) 24: The Historic Environment (2017)

Supplementary Planning Guidance Affordable Housing (2004)

Supplementary Planning Guidance IOCC Deign Guide for the urban and Rural Environment (2008) "SPG Design Guide"

Supplementary Planning Guidance Parking Standards (2008)

Supplementary Planning Guidance Planning Obligations (Section 106 Agreements) (2008)

Supplementary Planning Guidance Housing Mix (October 2018)

Anglesey AONB Management Plan 2015-2020 "AONB Management Plan"

Response to Consultation and Publicity

Cynghorydd Glyn Haynes: No observations received.

Cynghorydd Dafydd Rhys Thomas: Concern expressed as regards the traffic situation.

Cynghorydd John Arwel Roberts: No observations received.

Cynghorydd Robert Llewelyn Jones: No observations received.

Cynghorydd Trefor Lloyd Hughes: Requested that the planning application is called to the planning committee because the creation of such a large estate would have a serious effect on highway issues.

Cyngor Tref Caergybi / Holyhead Town Council: No observations received.

Uned Polisi Cynllunio ar y Cyd / Joint Planning Policy Unit: Conclusions as follows:

- The site is within the development boundary and forms site T11 in the JLDP which is designated as a housing allocation. Policy PCYFF 1 and Policy TAI 1 support residential development on allocated sites within development boundaries.
- Consideration needs to be given to any justification provided by the applicant for any local circumstances or site constraints that justifies a lower density otherwise the proposal is not in line with policy PCYFF 2 of the JLDP.

- The Housing Service will be able to advise you to enable you to reach a conclusion about Policy TAI 8 and whether the proposal provides an appropriate housing mix.
- Provided the proposal aligns with Policy TAI 8, a formal assessment of its impact on the Welsh language and culture is not required.
- You will need to be satisfied that the proposal complies with more generic policies that relate, e.g. to landscaping, vehicular access.

Swyddog Cefn Gwlad a AHNE / Countryside and AONB Officer: No observations received at the time of writing.

Dwr Cymru/Welsh Water: Conditional permission requiring the submission of a scheme for foul and surface water drainage and these comments have been confirmed as valid in relation to the amended proposals subject to the re-consultation.

Ymgynghorydd Ecolegol ac Amgylcheddol / Ecological and Environmental Advisor: Following the initial consultation further ecological information was requested including consideration of reptiles and ecological enhancements. Following the submission of a revised ecological report it was confirmed that generally that there were no objections subject to planning obligations and conditions recommended including: amphibian friendly drainage features, retention of existing boundary features and a method statement being provided by way of a planning condition to rebuild/repair existing walls, boundary features to be separated from gardens by fencing and modification made on plans and management notes in the Biodiversity Conservation Management Plan & topsoil turf translocated to an area in the centre of the application site, table provided listing which bird boxes are to be installed on which houses, ecological report amended to identify that existing scrub will be retained include scrub management in the Conservation Management Plan, Biodiversity Conservation Management Plan required by way of a planning condition and managed in the lifetime of the development by way of a legal agreement, amendment required to include the fill species list in Appendix c, ecological report amended to require no vegetation clearance between March to August.

Prior to the last planning committee the existence of the sett was brought the Local Planning Authority's attention by NRW and North Wales Police and on the basis of this new information it was indicated that a further survey should be undertaken to inform the case, in view of the protections in law which relate to badgers and badger setts, and of WG policy (TAN 5) for ensuring that there is a thorough ecological understanding of the site. It has now been confirmed that ecological information submitted with the planning application which included the additional information in relation to a badger set adjacent to the application site is acceptable subject to planning condition.

Gwasanaeth Addysg / Education Service: Taking into account comments from the applicants which points to educational capacity being available in the locality the council's Education Service have now confirmed that a reduced amount of £73, 542 will now be required towards education provision at Ysgol Kingsland.

lechyd yr Amgylchedd / Environmental Health: Considerations are described in relation to working hours, the use of pneumatic rock machinery, contaminated land and noise. A Construction Environmental Management Plan "CEMP" is required by way of a planning condition.

Llwybray Cyhoeddus / Public Rights of Way: No comments.

Gwasanaeth Cynllunio Archeolegol Gwynedd Archaeological Planning Service: Given the archaeology and the investigations undertaken in the vicinity the application site must be regarded as having the potential for as yet unidentified buried deposits. A staged archaeological evaluation prior to determination is not considered effective for a development of this scale and having regard to planning guidance a condition is recommended requiring an archaeological strip, map and record in advance of the development.

Ymgynghorydd Treftadaeth / Heritage Adviser: The proposed development would be some 500m to W of the grade II* listed Kingsland Windmill. In my opinion, although possibly visible from the listed building,

the proposed development site does not make a significant contribution to the heritage asset and consequently the proposals would not impact on the setting of the lb.

Strategol Tai / Housing Strategy: The need for affordable housing based on the council housing waiting list and the Tai Teg register is confirmed. To achieve the Local Development Plan the aim is to achieve 10% of affordable units. We are therefore satisfied that 4 out of the 36 dwellings will be developed as affordable units. We are satisfied with the housing mix, although properties suitable for older persons have not been considered.

Priffyrdd a Trafnidiaeth / Highways and Transportation: Initially confirmed that the design within the development was acceptable in principle subject to standard conditions. Also that insufficient information on what effect the additional traffic produced would have on the local highway network leading to the site especially at the bottom of Porthdafarch Road in the rea of Henddu Terrace and Mountain View where there are presently restrictions on traffic. It was considered that a transport statement was necessary in accord with policy TRA 1 since this is a sensitive area locally and additional traffic could have an adverse impact on existing problems.

The Highways Authority previously acknowledged that a Transport Assessment has been provided as part of the application but they have significant concerns with regards to the existing substandard situation on the public highway leading up to the site due to vehicles being parked along this highway constantly, reducing the road to a single carriageway for a significant length, that this part of the highway has become saturated and has reached its capacity. If the road has reached its capacity then they suggest no additional traffic. A Transport assessment has been commissioned by the highway authority to consider these concerns which should take up to 4 weeks to complete and then will need to be analysed before comments are provided. If the report confirms stated concerns the highway authority will be recommending refusal unless the applicant can provide an improvement. If the report suggests that the capacity has not been reached then they will be recommending conditional approval. Since the planning application was last considered by the planning committee in February the Highways Section have confirmed that a video survey was undertaken on the 4th February 2020 between the junction of Kingsland Road and the Tan yr Efail Estate to record any traffic problems on this section of the road including any queuing of vehicles. Further if queuing occurred it was recorded how many cars were involved and the duration of time taken in queuing, it was also recorded whether it was necessary for vehicles to mount the pavement to pass each other. Further that analysis of this video survey should occur by the week ending the 21.02.20 and that a recommendation should be available by the end of February 2020.

Highways also require that a pedestrian footway be provided along the whole frontage of the site and that it connects into the existing footway network leading into Holyhead. This is outside the red line plan submitted within this application. However, this land is Highway Land and not private 3rd party land therefore there should be no issues.

The Highway Authority commissioned a traffic and parking survey along Porthdafarch Road, from its commencement at the B4545/Kingsland Road Junction to the Tan yr Efail Estate junction. The survey was conducted on Tuesday 4 February 2020 and was for a duration of 24 hours and incorporated traffic queue analysis, vehicle parking occupancy and duration of stay and instances of vehicle movement conflict (reversing, pavement mounting, pulling in behind parked cars). On the basis of the aforementioned survey and having provided the applicant and opportunity to comment and submit their own assessment of the survey results the council's Highways Section have come to the conclusion that the increase in traffic from the development is significant on a highway where there is existing danger and is unacceptable without an improvement that would reduce this danger.

At the September Planning Committee it was reported that the Highways Section had withdrawn their objections and were recommending conditional permission. The conditions recommended included a requirement for a Traffic Regulation Order "TRO" for a one way street requiring that vehicles only travel in a northerly direction along Porthdafarch Road from the junction of Arthur Street to the junction with the B4545 Kingsland Road and a requirement that the developer funds the costs of the TRO process and works.

Adain Dechnegol (Draenio) / Technical Section (Drainage): Further to your consultation regarding the outline application for the above residential development, I can confirm that the foul and surface water drainage systems as detailed appear to be satisfactory in principle. However, it would be advisable to request the applicant to provide a Flood Risk and Hydrological Assessment for this site, to demonstrate the effects of an obstruction/structural failure of the culverted watercourse downstream and confirm any mitigation which may be necessary. In addition, should any subsequent application be submitted which amends the drainage scheme or site layout, then this would require an equivalent application to the Authority's SuDS Approval Body (SAB), incorporating a surface water drainage scheme which complies with new SuDS Statutory Guidance.

Following the submission of amended plans it has been confirmed that surface water drainage can be dealt with by way of a planning condition. Further that unless that there are local flooding issues surrounding the site of which I wouldn't be aware I agree that a flood risk assessment isn't necessary for the development.

Ymgynghorydd Tirwedd / Landscape Advisor: Following the initial consultation it was recommended that house types were re-considered in relation to their position relative to the site's topography, boundaries affected by visibility splays will require mitigation and that planning conditions should also include landscaping and its maintenance and boundary treatments. In relation to the amended plans it was confirmed that the layout had removed housing from the more elevated part of the site closest to the AONB. House types A and B (single storey) are located on the site boundaries with house type D (two storey) on the centre of the site. With regard to effects on the AONB and integration into the site, the layout now proposed addresses previous comments (layout is part of the Outline Planning application). The appearance of the buildings (materials and design) and landscaping will be subject to a Reserved Matters application. Further that the plan proposes native hedgerow and tree planting along the site's boundaries and in the open space area. The species proposed and mix are suitable. Final details of numbers will be required as a pre-commencement condition. The landscape strategy is broadly suitable (suitable to confirmation of the access and visibility splay) and no more information is required at this time.

Cyfoeth Naturiol Cymru / Natural Resources Wales: Does not object but the following comments are made in relation to the appropriateness of the landscaping and boundary treatment. No issues were raised in relation to protected species and it was not considered that the proposal was likely to have a significant effect on the Special Area of Conservation "SAC" or the Special Protection Area "SPA" at Glannau Ynys Cybi (because the application site is not under suitable management for choughs and is adjacent to existing developments).

NRW have also confirmed that they are content with the ecological information submitted with the planning application which included the additional information in relation to a badger set adjacent to the application site.

Following detailed comments on the landscaping scheme it has now been confirmed that NRW are content with the proposal subject to the requirement for a detailed landscaping scheme and management plan. Further that they are satisfied that the proposed development has taken into account the Anglesey AONB and rural context.

Llywodraeth Cymru (Priffyrdd) / Welsh Government (Highways): No direction.

Bwrdd iechyd Prifysgol Betsi Cadwaladr/ Betsi Cadwaladr University Health Board: No observations received.

At the time of writing a re-consultation is taking place with all consultees in relation to the addendum to the Transport Assessment proposing a Traffic Regulation Order for a one way street.

The planning application has been advertised as a major planning application on four occasions as follows:

Following the initial publicity in November 2018 eight objections were received on the following grounds:

- Increase in construction and operational traffic and resultant highway dangers (including access by emergency vehicles) specifically along Arthur Street and Mountain View where there are already issues due to the width of the road and visibility available due to parked cars along the street. Also the impact of traffic on the environment. No improvements are proposed as part of the planning application.
- Porthdafarch Road is already in a poor condition and additional traffic will exacerbate this.
- There should be a mechanism for preventing the houses being sold as rental or holiday homes so that they are affordable to local families.
- Unfair that letter are only sent to properties adjacent to the application site.
- Need for the development given the housing development in Llaingoch which it is understood are not being sold.
- Redevelopment should be preferred to the development of a greenfield site.
- The proposed development does not include access to the writer's land such that it will become landlocked and unavailable for further residential development.
- Concerns are raised and assurances requested as regards the drainage ditch along the existing Cae Rhos boundary.

In December 2019 amended plans were submitted which reduced the total number of dwellings by 2 (from 38 to 36) increased the distances from the rear elevations to the rear boundaries on a number of plots and changed one of the house types. A Transport Assessment was also provided. This information was advertised in November 2019 and (number) objections received on the following grounds:

- Issues are raised in relation to existing problems, the volume of traffic likely to result from the development, damage to parked vehicles, congestion, speed, emergency vehicle access along Porthdafarch Road having regard to the transport assessment submitted in support of the planning application.
- Loss of light on the adjacent bungalows at Cae Rhos.
- Ecology including bats present on the application site.
- Need for additional housing on this greenfield sites given other residential developments which are occurring in the vicinity.
- Morlais scheme has selected Porthdafarch Mill Road route for onshore cabling, cable trenching will result in additional traffic problems.

In May 2020 additional information comprising an update of the ecology report and the applicant's response to the Arup Report produced by the Highway Authority were received. The advertising of this information was delayed by the Covid situation but the publicity period has now expired on the 01.07.20. Three objections have been received on the following grounds:

- Development would impact on wildlife notably badgers.
- Impacts generally on the AONB which would impact on tourism.
- There is previously developed land available within the settlement boundary.
- Extra traffic resulting from the development. Issues in relation to existing problems along Lon Porthdafarch are reiterated and it is stated that the construction and operation of this development will exacerbate these problems.
- Perceived inaccuracies and differences of opinion are expressed in relation to the highway information submitted by the applicant's is listed including that Arthur Street is one way, that there are no passing places available when residents are at home in Arthur Street and Hendy Terrace.
- 36 residential units is excessive.

Houses would be out of place adjacent to bungalows at Cae Rhos.

The addendum to the Transport Assessment proposing a Traffic Regulation Order for a one way street is currently being advertised with a press notice, site notices and individual notification letters. The publicity

period will expire on the 08.10.20. Any representations received will be reported at the Planning Committee.

Relevant Planning History

No material planning history.

Main Planning Considerations

Background Following the submission of the amended plans and additional information in December 2019 it was recommended that a site visit was convened at the Planning Committee in January 2020 and this was convened on the 22.02.20.

At the February Planning Committee the planning application was deferred due to outstanding matters in relation to: Highway concerns, the provision of upper and lower limits in relation to the amended house types in the Design and Access Statement and clarification of NRW's position in relation landscaping/along the south eastern boundary of the application site.

At the March planning committee it was explained that additional ecological information on badgers would be required as NRW.

The planning application was scheduled to be considered at the April 2020 Planning Committee but this meeting was cancelled due to the Covid 19 situation.

The next planning committee where planning application were being considered took place in July 2020 and in accord with the applicant's request the planning application was deferred to enable further discussions to take place with the Highway Authority.

The planning application has been deferred at planning committee since February for a variety of reasons. The highway and ecological reasons for the deferral are considered in more detail in the relevant sections of the committee report below.

At the September planning committee the Highway Authority withdrew their objection to the planning application and it was resolved to approve the planning application. Following the receipt of legal advice the council subsequently requested that the applicant's formally submit their proposal for a one way system along Porthdafarch Road and these details are currently being consulted and publicised. An update on these matter will be provided at the planning committee.

Principle of Residential Development Holyhead is identified as an urban service centre with the JLDP which is the highest level of settlement on the island. Because of the sustainability credentials of these settlements a higher proportion (53%) of new development will be expected to take place in them.

The application site is located on an allocated site (T11) within the settlement boundary of Holyhead under the provisions of PCYFF 1 and the principle of residential development is therefore acceptable and aligns with policy TAI 1, further the JPPU have confirmed that at present capacity exists in the settlement and that no Welsh Language Statement is required with the planning application. A satisfactory record of how the Welsh language was considered in drawing up the planning application has been provided with the Design and Access Statement submitted with the planning application.

The proposal is made for 36 units (which equates to a density of 0.26 units per hectare) whereas it is estimated in the JLDP that the enquiry site could accommodate 53 units (based on 30 a hectare). As per the comments of the JPPU Consideration needs to be given to any justification provided by the applicant for any local circumstances or site constraints that justifies a lower density otherwise the proposal is not in line with policy PCYFF 2 of the JLDP. The Design and Access Statement submitted with the planning application explains that the development has been designed to be in keeping with surrounding sites in a semi-rural setting adjacent to the AONB that it has also not been possible to achieve the density sought in

the JLDP due to onsite provision of open space requirements, spacing requirements for dwellings and road adoption standards. Added to these considerations are the ecological and landscaping considerations described in the relevant sections of the report below.

Policy TAI 8 of the JLDP requires that the mix of housing in a development are appropriate and align with the need of the area. The mix of dwellings comprises eight 3 bed two storey semi-detached (type a), twenty 2 bed one and a half storey semi-detached (type b) and eight 2 bedroom two storey terrace dwellings (type c). The Design and Access Statement explains how the mix was derived having regard to the SPG Housing Mix and concludes that the scheme meets the need 2 and 3 bedroom dwellings in Holyhead. The council's Housing Service confirm that they are satisfied with the housing mix proposed in the development, although the comments note that properties suitable for older persons have not been considered as part of the assessment.

Policy TAI 15 requires that part of the proposed development is provided for affordable housing purposes and in Holyhead this equates to 10% of the overall number of units which equates to 3.6 units. The council's Housing Service has confirmed that there is a need for affordable housing based on the council housing waiting list and the Tai Teg register is confirmed and have also confirmed that they are satisfied for 4

Highway Considerations and Sustainability The planning application has been called to the planning committee by a local member who considers that the scale of the development would result in significant highway issues. As detailed in the consultation section of this report principal objections received relates to the adequacy of the highway network at the bottom of Porthdafarch Road at Henddu Terrace and Mountain View. The primary concern is that the additional traffic produced by the proposed development would exacerbate existing congestion and a lack of visibility of oncoming vehicles which is tantamount to a single carriageway along these streets due to cars owned by occupants of the terraced houses being parked along one side of the highway.

It is material that the application site is allocated for residential purposes in the JLDP and that at part of this process the adequacy of the highway network serving the development would have been assessed in preparing the plan. It is also material that the number of dwellings proposed at 36 is 17 units (approximately 30%) less than that forecast in the JLDP.

At the Planning Committee in February 2020 it was reported that the Highway Authority had significant concerns that the public highway leading to the application site along Henddu Terrace and Mountain View was substandard due to parked vehicles reducing the carriageway width for a significant length such that it may be saturated and at capacity. A transport assessment was commissioned by the Highway Authority which concluded that the increase in traffic from the development is significant on a highway where there is existing danger and is unacceptable without an improvement that would reduce this danger. The applicant's were provided with a copy of the transport assessment in April and thereafter submitted a rebuttal in May which was further considered by the Highway Authority who confirmed that they maintained their objection. At the July planning committee the planning application was deferred at the applicant's request as they only recently received confirmation of the Highway Authority's position and required additional time to facilitate further discussions. In the August Planning Committee the recommendation was that the planning application was refused but it was agreed by all parties that the application was deferred so as to enable consideration of the applicant's offer to transfer land at the rear of Porthdafrach Road to the council for use as a car park.

At the September planning committee the Highway Authority withdrew their objection to the planning application and it was resolved by the planning committee to approve the planning application. The council's Highways Section withdrew their objection conditional upon a requirement for a Traffic Regulation Order "TRO" for a one way street requiring that vehicles only travel in a northerly direction along Porthdafarch Road from the junction of Arthur Street to the junction with the B4545 Kingsland Road. From Kingsland Road vehicular access south along Porthdafarch Road then will only be permitted via Arthur Street which is already one way only south towards Porthdafarch Road. An addendum to the Transport Assessment has been submitted as part of the planning application which proposes TRO for

this one way system and this is being consulted and publicised as part of this planning application. An update will be provided at the planning committee.

A TRO is a legal document which can only be prepared by the Highway Authority that restricts or prohibits the use of the highway network with the aim of improving road safety and access. As part of the TRO process there will be a separate TRO consultation with local members, Holyhead Town Council and local residents. A legal agreement requiring that the developer funds the costs of the TRO process and works has been recommended as part of any planning permission granted.

It is recommended that planning permission is approved conditional upon the TRO for the one way system being secured, which means that it is approved and implemented. In accord with the comments of the council's Highways Section if the TRO is not secured then the planning condition will prevent the development being implemented.

Relationship with the Surroundings and the AONB: The south western boundary of the application site abuts the AONB. Policy AMG 1 states that proposals must where appropriate have regard to the relevant AONB Management Plan and there are also statutory requirements in this regard. The AONB Management Plan requires assessment of proposals within 2km of the AONB. The amended plans received address the comments of the council's Landscape Adviser in removing two storey developments from the elevated part of the application. Since the last committee report in February NRW have confirmed that they are content with the proposals subject to a requirement for a detailed landscaping and management plan the requirements of which can be drafted into a planning condition by the Local Planning Authority.

Relationship with Adjacent Properties The council's SPG Design Guide provides guidance on the proximity of development to other properties and boundaries to prevent overlooking and other unacceptable impacts. Amended plans were received in the course of determining the planning application which increased the distances from the rear elevations of the dwellings to the boundaries at the bottom of their rear gardens. The distances are now acceptable such that there will not be any unacceptable impacts on the residential amenities of the existing residential property to the south west at Rowen or to the north east at Cae Rhos. The distances from the rear elevations of the dwellings on plots 9 and 10 to the boundary with the agricultural land to the rear is around 6.7 metres whereas the guidance prescribes 7.5 metres. Given that the distance deficit is less than 1 metre and that the dwellings back on to agricultural land this is considered acceptable in this instance.

In terms of the impact of the proposed development on the residential amenities of adjacent residential and other properties it is considered that this can be satisfactorily regulated by the use of a Construction Environmental Management Plan which will regulate working times and other construction activities as recommended in the comments of the council's Environmental Health Section.

Ecology and Biodiversity: At the March planning committee it was reported that it had been brought to the Local Planning Authority's attention by NRW that following a report from a member of the public that there is a badger sett in close proximity to the application which has not been identified in the ecological survey submitted with the planning application. Additional ecological information was provided by the applicant in May 2020 to address this matter and both NRW and the council's Ecological and Environmental Adviser are content subject to conditions that the development is undertaken strictly in accord with this information including necessary mitigation measures.

No issues were raised by NRW in relation to protected species and it was not considered that the proposal was likely to have a significant effect on the Special Area of Conservation "SAC" or the Special Protection Area "SPA" at Glannau Ynys Cybi.

The retention of scrub areas, proposed indigenous landscaping and the provision of bird nesting boxed on the dwellings would provide an enhancement of the type required under the Environment (Wales) Act 2016.

Other Matters: Policy ISA 5: of the JLDP requires that new housing proposals for 10 or more dwellings in areas where existing open space cannot meet the needs of the proposed development, will be expected to provide suitable open space provision in accord with the policy. As part of the proposed development 972m2 of equipped play space is to be provided and 1450m2 of open space and the JPPU have confirmed that this meets the requirements of the policy.

The application site comprises agricultural land and PPW states Grade 1, 2 and 3a agricultural land should only be developed if there is an overriding need for the development, and either previously developed land or land in lower agricultural grades is unavailable, or available lower grade land has an environmental value recognised by a landscape, wildlife, historic or archaeological designation which outweighs the agricultural considerations. In this instance the application site is allocated such that the aforementioned considerations would have been systematically assessed as part of the overall process of preparing the JLDP.

The council's Education Section have confirmed that a financial contribution will be required towards providing additional year 12 and 13 pupil capacity at Holyhead High School and on this basis a planning obligation has been recommended requiring a financial contribution of £73, 542 as part of the development.

Surface water from the development will need to be disposed of via a SuDS system and approval will be required from the Suds Approving Body which is an arm of the council. Based on the information provided by the agent the council's Drainage Advisor is content to deal with this by way of a planning condition. Similarly Welsh Water are content with the proposal on surface water drainage grounds subject to a requirements for a planning conditions requiring that full details of the scheme are provided.

Conclusion

The application site is allocated for residential purposes in the JLDP and all matters except highway considerations have been resolved some time back as reported previously to the planning committee. The Highway Authority have now withdrawn their previous objections to the proposal subject to the requirements for a TRO as described in the report. An addendum to the Transport Assessment has been submitted as part of the planning application which proposes TRO for a one way system requiring that vehicles are only permitted to travel in a northerly direction along Porthdafarch Road from the junction of Arthur Street to the junction with the B4545 Kingsland Road and this is currently being consulted and publicised as part of this planning application. An update will be provided at the planning committee.

The decision considers the duty to improve the economic, social, environmental and cultural well-being of Wales, in accordance with the sustainable development principle, under section 3 of the Well-Being of Future Generations (Wales) Act 2015 (the WBFG Act). The decision takes into account the ways of working set out at section 5 of the WBFG Act and it is considered that this decision is in accordance with the sustainable development principle through its contribution towards one or more of the Welsh Ministers' well-being objectives set out in section 8 of the WBFG Act.

In terms of the Well-being of Future Generations (Wales) Act 2015 it is considered that the proposed development contribute towards a more prosperous and resilient Wales in terms of the economic and biodiversity improvements being proposed as part of the development. In addition given that affordable housing will be secured as part of the proposal it is considered that the proposal will result in a more equal and cohesive Wales.

Recommendation

Subject to the expiry of the notification and consultation periods on the 08.10.20 and no representations being received which raise new material considerations that delegated powers are granted to officers to grant planning permission subject to the completion of a legal agreement containing the following obligations:

Affordable Housing – Provision of 4 two bedroom affordable housing units to be sold as such on the open market or to a Registered Social Landlord (Plots 29, 30, 31 and 32).

Open Space – Provision of 972m2 of equipped play space (including full details of equipment to be provided) and 1450m2 of open space. Details of the maintenance and long term management of these areas including associated boundaries shall be approved by the Local Planning Authority prior to their use.

Education - A financial contribution of £73, 542 towards providing educational provision at Ysgol Kingsland.

Traffic Regulation Order "TRO" – The developer is responsible for undertaking a pre-order consultation and submitting this information along with full design details of the TRO required under planning condition (24) to the Highways Authority. The Highways Authority will then submit the order and we will arrange for it to be put in place, if approved. The developer will be liable to pay the costs of the TRO and this is a sum to be agreed when a final design has been submitted and agreed.

Thereafter that planning permission is granted subject to the following planning conditions:

In addition the Head of Service be authorised to add to, remove or amend/vary any condition(s) before the issuing of the planning permission, providing that such changes do not affect the nature or go to the heart of the permission/development.

(01) The development hereby permitted shall be begun before the expiration of (five) years from the date of this permission.

Reason To comply with the requirements of Section 91(1) of the Town and Country Planning Act 1990.

(02) The development hereby permitted shall be carried out in strict conformity with the details shown on the approved plans, and contained in the form of application and in any other documents accompanying such application as listed below, unless specified otherwise in any conditions of this planning permission:

Location/ Block Plan Existing 1461-A3-01

Location/ Block Plan Existing 1461-A3-02

House Type A (Gogarth) Proposed Elevations 1461-A3-03

House Type A (Gogarth) Proposed Ground Floor Plan 1461-A3-03

House Type A (Gogarth) Proposed First Floor Plan 1461-A3-05

House Type B (Piscar) Proposed Elevations 1461-A3-06

House Type B (Piscar) Proposed Floor Plan 1461-A3-07

House Type D Proposed Elevations 1461-A3-08

House Type D Proposed Ground & First Floor Plan 1461-A3-13

Typical cross section through Road/ boundary wall 1461-A3-13

Location/ Block Plan Proposed 1461-A3-14

Proposed Landscape Strategy Plan 2019048/LSP/01

Reptile and Breeding Bird Survey (January 2020) Egniol

Technical Note (14 June 2019) SCP

Technical Note (14 September 2020) SCP

Design and Access and Planning Statement (November 2019) Cadnant Planning

Habitat Assessment four Choughs (September 2018) Egniol.

Reason: To ensure that the development is implemented in accord with the approved details.

(03) If contamination is encountered in the implementation of the development hereby approved it shall be fully assessed in an appropriate remediation scheme which shall be submitted to and approved in writing by the Local Planning Authority. The relevant parts of the application site shall thereafter be remediated in accordance with the scheme of remediation approved under the provisions of this planning condition.

Reason To ensure that any contaminants present have been remediated to safeguard occupants and users of the development.

(04) No development shall commence until a drainage scheme for the site has been submitted to and approved in writing by the local planning authority. The scheme shall provide for the disposal of foul, surface and land water, and include an assessment of the potential to dispose of surface and land water by sustainable means. Thereafter the scheme shall be implemented in accordance with the approved details prior to the occupation of the development and no further foul water, surface water and land drainage shall be allowed to connect directly or indirectly with the public sewerage system.

Reason: To prevent hydraulic overloading of the public sewerage system, to protect the health and safety of existing residents and ensure no pollution of or detriment to the environment. Also in the interests of ecology.

(05) No development shall take place until details of the proposed slab levels of the building(s) in relation to the existing and proposed levels of the site and the surrounding land. The proposed development shall be constructed with the approved slab and ground levels.

Reason For the avoidance of doubt and to ensure a satisfactory form of development.

(06) No development shall commence until full details of all external materials (including roofing materials) and finishes (which shall include such details for all building(s)), Hard Landscaped Areas, engineering operations and all other works associated with the development) which shall include colours, construction details (where appropriate) has been submitted to and approved in writing by the Local Planning Authority. The details approved under this condition shall be implemented in full and adhered to in the completion of the development hereby approved. Hard Landscaped Area means drives, paths and other permeable or hard surfaced areas.

Reason: In the interests of visual amenities of the locality and to conserve and enhance the Area of Outstanding Natural Beauty.

(07) The provisions of Part 1, Classes A and B of the Town and Country Planning (General Permitted Development) (Wales) Order 2013 (or any amendment or Order re-voking or re-enacting that Order) are hereby excluded on plots 1, 2, 3 and 4.

Reason In the interests of the amenities of the existing residential properties in proximity.

(08) Notwithstanding the plans hereby approved no development shall take place until full details of a scheme indicating all of the proposed means of enclosure around and within the application site whether by means of walls or fences has been submitted to and approved in writing by the Local Planning Authority. The approved means of enclosure shall be constructed or erected prior to the occupation of the dwelling(s) to which it relates and it shall thereafter be retained in the lifetime of the development hereby approved and any replacement wall or fencing shall be to an equivalent specification.

Reason To ensure that the details and appearance of the development are acceptable to the Local Planning Authority and to protect the amenities of adjacent residential properties.

- (09) Notwithstanding the plans hereby approved no development shall commence until the following details have been submitted to and approved in writing by the Local Planning Authority:
- (a) A Landscaping Scheme for the development hereby approved which provides for the retention of existing trees, hedges and retention/provision of landscape areas/features identified as mitigation, compensation and enhancement in the Reptile and Breeding Bird Survey (January 2020) Egniol. The Landscaping Scheme to be submitted shall show the proposed planting including species, size and their density and distinguish trees, hedges and other existing landscape areas/features to be retained showing where applicable their species, spread and maturity together with measures for protection in the course of the development hereby approved.

(b) A Management Plan which includes a method statement and detailed measures for the maintenance and monitoring of the Landscaping Scheme approved under the provisions of 10(a).

The Landscaping Scheme and Management Plan to be approved in writing under the provisions of this planning condition shall be implemented not later than the first planting season following the occupation of the development hereby approved or its completion, whichever is the sooner. The provisions of the Management Plan shall where applicable under the provisions of the scheme to be approved in writing under 10(b) above be maintained for the lifetime of the development hereby approved.

Reason In the interests of the visual amenities of the area and to secure an ecological enhancement.

(10) Any trees or shrub which forms part of the approved Landscaping Scheme which within a period of five years from planting fails to become established, becomes seriously damaged or diseased, dies or for any reason is removed shall be replaced in the next planting season by a tree or shrub of a similar species, size and maturity.

Reason In the interests of the visual amenities of the area and biodiversity.

(11) The application site shall be developed strictly and entirely in accord with the Reptile and Breeding Bird Survey (January 2020) Egniol and the Habitat Assessment four Choughs (September 2018) Egniol.

Reason: In the interests of ecology and biodiversity.

(12) No development shall commence until a Construction Environmental Management Plan "CEMP" has been submitted to and approved in writing by the Local Planning Authority. The CEMP shall include general environmental provisions relating to the construction of the development and, as a minimum, shall include detail of:

The sustainability of the construction methods to be employed;

Full specification(s) of external lighting (if any)

Working hours during the construction

Dirt and dust control measures and mitigation

Noise, vibration and pollution control impacts and mitigation;

Water quality and drainage impacts and mitigation.

Precautionary reasonable avoidance measures "RAMS" for protected species.

Existing hedge and tree protection measures.

Height, specification and colour of safety all fencing and barriers to be erected in the construction of the development hereby approved.

Monitoring and compliance measures including corrective/preventative actions with targets in the CEMP which shall accord where relevant with British Standards.

The development hereby approved shall be undertaken in accordance with the approved CEMP.

Reason: To safeguard against any impact the construction of the development may have on the environment, landscape, local ecology and local amenity.

(13)

- a) No development (including trial pitting, topsoil strip or other groundworks) shall take place until a specification for a programme of archaeological work has been submitted to and approved in writing by the Local Planning Authority. The development hereby shall be carried out and all archaeological work completed in strict accordance with the details as may be approved in writing by the Local Planning Authority.
- b) A detailed report on the archaeological work, as required by condition 13 (a), shall be submitted to and approved in writing by the Local Planning Authority within twelve months of the completion of the archaeological fieldwork.

Reasons: 1) To ensure the implementation of an appropriate programme of archaeological mitigation in accordance with the requirements of Planning Policy Wales 2016 and TAN24: The Historic Environment. 2) To ensure that the work will comply with Management of Archaeological Projects (MAP2) and the Standards and Guidance of the Chartered Institute for Archaeologists (ClfA).

- (14) The development hereby approved shall not commence until the Local Planning Authority have approved in writing a scheme of works which shall be based on a topographical survey in respect of the following:
- i. The re-alignment and reinstatement of stone walls along the frontage of the application site to provide visibility splays of 2.4 metres by 70 metres either side of the proposed vehicular access to the development from the public highway.
- ii. Provision of a minimum 2 metre pedestrian footway long the whole frontage of the application site and thereafter from the proposed vehicular access of the development hereby approved to the existing pavement at the existing vehicular entrance to the Cae Rhos estate.

No other part of the development hereby approved shall commence until those works to be approved in writing under the provisions of (i) and (ii) of this planning condition have been implemented and completed.

Reason To provide adequate inter-visibility between the vehicular access of the development and the existing public highway and to minimise danger and inconvenience to users of the highway and the development. Also to conserve and enhance the Area of Outstanding Natural Beauty.

(15) The vehicular access to the development hereby approved shall be constructed with 2.4 metre by 70 metre splays on either side.

Within the vision splay lines nothing exceeding 1 metre in height above the level of the adjoining carriageway of the public highway shall be permitted at any time.

Reason: To provide adequate inter-visibility between the access and the existing public highway for the safety and convenience of users of the highway and the access.

(16) The vehicular access to the development hereby approved shall be laid out and constructed strictly in accordance with the submitted plan before the use hereby permitted is commenced and thereafter shall be retained and kept free from permanent obstruction and used only for access purposes.

Reason: In order to minimise danger, obstruction and inconvenience to users of the highway and the development.

(17) The vehicular access to the development hereby approved shall be constructed with its gradient not exceeding 1 in 20 for the first 5 meters back from the nearside edge of the adjoining carriageway of the public highway.

Reason: In order to minimise danger, obstruction and inconvenience to users of the highway and the development.

(18) The vehicular access to the development hereby approved shall be completed with a bitumen surface for the first 5 meters from the nearside edge of the public highway.

Reason: In order to minimise danger, obstruction and inconvenience to users of the highway and the development.

(19) No surface water from the development shall discharge onto the public highway. No development shall commence until full design details for the surface water drainage of the development have been submitted to and approved in writing by the local planning authority. No dwelling shall be occupied until the approved scheme has been implemented and is fully operational.

Reason: In order to minimise danger, obstruction and inconvenience to users of the highway and the development.

- (20) No development shall commence until plans have been submitted to and approved in writing by the local planning authority showing full specifications of the following:
- longitudinal and cross section through the service road showing the proposed road levels relative to the existing and proposed ground levels.
- the surface water drainage and means of disposal including the position of gullies, pipe diameters, design data and outfall.
- the location and the type of highway street lighting furniture.

The development hereby approved shall be completed in accord with details to be approved under the provisions of this planning condition.

Reason: In order to minimise danger, obstruction and inconvenience to users of the highway and the development.

(21) The estate road(s) and its access shall be designed and constructed in accordance with 'Residential Road Adoption requirements, Anglesey' (Copy enclosed with this decision notice).

Reason: In order to minimise danger, obstruction and inconvenience to users of the highway and the development.

(22) The estate road(s) shall be kerbed and the carriageway and footways finally surfaced and lighted before the last dwelling on the estate is occupied or within 2 years of the commencement of the development.

Reason: In order to minimise danger, obstruction and inconvenience to users of the highway and the development.

- 23) The commencement of the development shall not take place until there has been submitted to and approved in writing by the local planning authority a Construction Traffic Management Plan "CTMP". The CTMP shall include:
- (i) The routing to and from the site of construction vehicles, plant and deliveries.
- (ii) The type size and weight of construction and delivery vehicles to be used in connection with the construction of the development, having regard to the geometry, width, alignment and structural condition of the highway network along the access route to the site;
- (iii) The timing and frequency of construction and delivery vehicles to be used in connection with the development, having regard to minimising the effect on sensitive parts of the highway network and

construction routes to the site, including regard for sensitive receptors e.g. schools and network constraints:

- (v) Measures to minimise and mitigate the risk to road users in particular non-motorised users;
- (vi) The arrangements to be made for on-site parking for personnel working on the construction of the development hereby approved and for visitors;
- (vii) The arrangements for loading and unloading and the storage of plant and materials;
- (viii) Details of measures to be implemented to prevent mud and debris from contaminating the adjacent highway network;

The construction of the Development shall be completed in accordance with the approved CTMP.

Reason: To ensure reasonable and proper control is exercised over construction traffic and construction activities in the interests of highway safety.

(24) The dwelling(s) hereby approved shall not be occupied until the car parking space(s) for those dwelling(s) have been completed. The car parking spaces(s) shall be retained for these purposes in the lifetime of the development hereby approved.

Reason: To ensure that the development does not result in any road / parking problems.

(25) No development shall commence until a Traffic Regulation Order "TRO" for a one way street requiring that vehicles only travel in a northerly direction along Porthdafarch Road from the junction of Arthur Street to the junction with the B4545 Kingsland Road has been secured by the Local Highway Authority.

Reason To mitigate the additional traffic generated by the proposed development which would be detrimental to the free flow of traffic and road safety.

The development plan covering Anglesey is the Anglesey and Gwynedd Joint Local Development Plan (2017). The following policies were relevant to the consideration of this application: PS 1, ISA 1, ISA 5, PS 4, TRA 2, TRA 4, PS 5, PS 6, PCYFF 1, PCYFF 2, PCYFF 3, PCYFF 4, PCYFF 6, TAI 1, TAI 8, TAI 15, AMG 1, AMG 3, AMG 5, PS 19, PS 20, AT 4.

In addition the Head of Service be authorised to add to, remove or amend/vary any condition(s) before the issuing of the planning permission, providing that such changes do not affect the nature or go to the heart of the permission/development.



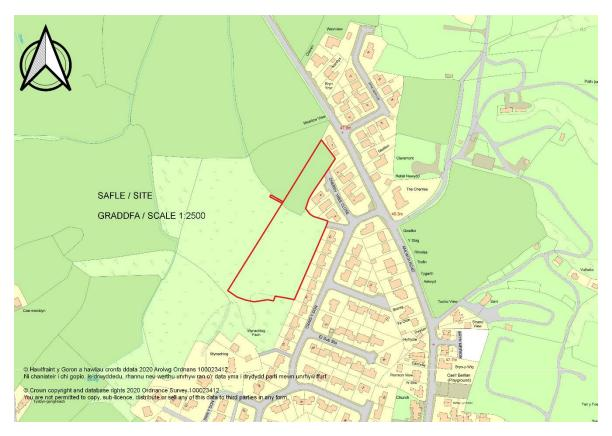
Planning Committee: 07/10/2020 **12.1**

Application Reference: FPL/2019/217

Applicant: Mr Dylan Davies

Description: Full planning application for the erection of 17 affordable dwellings, construction of two new vehicular and 3 new agricultural accesses, installation of a pumping station together with soft and hard landscaping on land adjacent to

Site Address: Craig y Don Estate & Cherry Tree Close, Benllech



Report of Head of Regulation and Economic Development Service (Iwan Jones)

Recommendation: Permit

Reason for Reporting to Committee

The application has been called into the Planning and Orders Committee for determination by Local Members Ieuan Williams and Margaret Roberts.

Proposal and Site

The application is submitted for the construction of 17 affordable dwellings together associated developments. The application site will be accessed from two new separate vehicular accesses from Cherry Tree Close and Craig y Don Estates. The application also entails 3 number of agricultural accesses and the construction of a pumping station. The application has been amended on several

occasions. The main amendment was the reduction of the number of units from 29 to 17 dwellings. The latest amendments include additional landscaping at the boundary and reduction of agricultural accesses.

The application site is approximately 1.08 hectares with a Local Wildlife Site. The land is within the Area of Outstanding Natural Beauty (AONB) and lies immediately adjacent to the settlement boundary of Benllech as identified within the Joint Local Development Plan (JLDP).

The access from the Craig y Don estate will serve 16 dwellings whilst the access from Cherry Tree Close will serve the remaining dwelling. The proposed development will include new estate roads to serve the proposed dwellinghouses. The proposed dwellinghouses will be located across the site varying form 2, 3 and 4 bedroom single and two storey units. The majority to the dwellinghouses are semi-detached properties whilst some are detached units. The proposed development also includes a mixture of single and two storey dwellinghouses. All dwellings are provided with designated parking and private amenity spaces. As part of the proposed development amenity land will be allocated across two separate areas. The pumping station is located to the western part of the site.

The application site is surrounded by residential properties to the north, east and south. Grassland is located to the west and south. The topography of the land is generally level with a slight depression in the centre of the site. The application site is predominately surrounded by hedgerows.

Key Issues

Whether or not the proposal is justified in this location, complies with local and national polices and whether the proposal will have an impact upon the neighbouring properties, character and amenity of the area, Area of Outstanding Natural Beauty (AONB), Designated Wildlife site and highway safety.

Policies

Joint Local Development Plan

Policy TAI 15: Affordable Housing Threshold & Distribution

Policy TAI 16: Exception Sites

Policy TAI 4: Housing in Local, Rural & Coastal Villages

Policy PCYFF 2: Development Criteria

Policy PCYFF 4: Design and Landscaping

Policy PCYFF 3: Design and Place Shaping

Policy PCYFF 1: Development Boundaries

Policy PCYFF 6: Water Conservation

Policy PCYFF 5: Carbon Management

Policy ISA 2: Community Facilities

Policy ISA 5: Provision of Open Spaces in New Housing Developments

Strategic Policy PS 2: Infrastructure and Developer Contributions

Policy ISA 1: Infrastructure Provision

Strategic Policy PS 4: Sustainable Transport, Development and Accessibility

Policy TRA 2: Parking Standards

Policy TRA 4: Managing Transport Impacts

Strategic Policy PS 5: Sustainable Development

Strategic Policy PS 6: Alleviating and Adapting to the Effects of Climate Change

Policy AMG 1: Area of Outstanding Natural Beauty Management Plans

Policy AMG 5: Local Biodiversity Conservation

Response to Consultation and Publicity

С	Consultee	Response
		•

Gwasanaeth Addysg / Education Service	The Lifelong Learning Department of Anglesey Council have confirmed that no commuted sum is required in this instance.
lechyd yr Amgylchedd / Environmental Health	Conditional Approval
Uned Polisi Cynllunio ar y Cyd / Joint Planning Policy Unit	General comments made with respect to polices contained within the Joint Local Development Plan (JLDP).
Gwasanaeth Cynllunio Archeolegol Gwynedd Archaeological Planning Service	Conditional Approval
Cynghorydd Vaughan Hughes	No Response
Cynghorydd Ieuan Williams	Referred the application to the Planning and Orders Committee. The Local Member considered the proposed development does not comply with national or local planning policies. The proposed development would put an increased pressure upon local schools and existing highway network. The Local Member also considers that the proposed development should be subject to an EIA and as such raises concerns that the proposed development will have a negative impact upon the AONB and Local Wildlife Site.
Cynghorydd Margaret Murley Roberts	Referred the application to the Planning and Orders Committee. Concerns that the application site is located outside the development boundary and an increased pressure upon schools, parking etc
Cyngor Cymuned Llanfair Mathafarn Eithaf Community Council	Concerns regarding over development, number of units being proposed and inadequate access and substantial traffic within the area.
Dwr Cymru/Welsh Water	Conditional Approval
Ymgynghorydd Ecolegol ac Amgylcheddol / Ecological and Environmental Advisor	Legal Agreement required to accommodate the mitigation and enhancement measures proposed to the designated Wildlife Site.
Ymgynghorydd Tirwedd / Landscape Advisor	Conditions proposed to mitigate the impact upon the AONB
Priffyrdd a Trafnidiaeth / Highways and Transportation	Conditional approval recommended.
Cyfoeth Naturiol Cymru / Natural Resources Wales	Conditional Approval
Draenio Gwynedd / Gwynedd Drainage	No Objection
Strategol Tai / Housing Strategy	There is a demand for the affordable units being proposed which has been confirmed within a housing needs survey.
Swyddog Cefn Gwlad a AHNE / Countryside and AONB Officer	Application should be considered in line with AONB Management Plan and Policy AMG 1 of the JLDP. Questioned whether other sites have been

	considered for the proposed development. Concern that further encroachment is made into the AONB if the application is approved.
1	The proposal has been advertised through the posting of a notice on site together with the distribution of personal letters of notification to the occupiers of neighbouring properties. A notice was also placed within the local newspaper. The publicity process has been undertaken on three occasions. The latest date for the receipt of any representation was the 24/09/2020. At the time of writing this report, 23 representations had been received at the department. The points are summarised below:
	Concerns with respect to planning policy and the land is situated outside the development
	boundary.
	 Concerns regarding school capacity and local infrastructure. Concerns regarding highways safety, access, parking places and increased traffic. Concerns regarding disruption during the construction phase. Concerns regarding flooding.
	□ Concerns regarding ecology.
	 Concerns regarding Area of Outstanding Natural Beauty (AONB). Concerns regarding impact upon amenity of existing nearby residents. Concerns regarding Welsh Language.
	In response to the points raised the Local Planning Authority responds as follows: ☐ An assessment with respect to the location of the site and planning policy is outlined within the
	main core of the report.
	The impact upon the existing infrastructure including the local school has been assessed as part of the application. This is elaborated upon within main core of the report.
	☐ The Local Highways Authority have assessed the application and raised no object to the application.
	Conditions will be attached as part of the application to mitigate and minimise nuisance to nearby properties and road users during the construction phase.
1	Due to the size and nature of the development it will be necessary to provide an application to the SAB for approval prior to the commencement of the building work. Until an application is made to the SAB there remains some uncertainty whether the proposed site layout would enable full compliance with the suite of national SuDS standards. Welsh Water and Natural Resources for Wales have assessed the application and raised no objection.
	☐ An Ecology Appraisal has been submitted as part of the application. The Authority's ecologist
	together with Natural Resources for Wales have assessed the application and are satisfied with the proposed development subject to conditions and legal agreement.
	The impact upon the AONB is assessed within the main core of the report
	The impact upon the amenities of nearby residential properties have been assessed as part of the
į	application. This is elaborated upon within the main core of the report.
	☐ A Welsh Language Impact Assessment has been submitted as part of the application. It is
(considered the impact upon the Welsh Language will be comparatively low.

Relevant Planning History

SCR/2019/46 - Screening opinion for the erection of 29 affordable dwellings, construction of two new vehicular and 4 new agricultural accesses, installation of a pumping station together with soft and hard landscaping on land – EIA Not Required 23/08/2019

Main Planning Considerations

The site is located immediately adjacent to the development boundary of Benllech. In terms of the principle of housing development, the development boundary is considered under policy TAI 16 of the Joint Local Development Plan (JLDP). In accordance with this Policy all units would have to be affordable housing that meets a defined local need. The policy states:

"Where it is demonstrated that there is a proven local need for affordable housing (as defined in the Glossary of Terms) that cannot reasonably be delivered within a reasonable timescale on a market site inside the development boundary that includes a requirement for affordable housing, as an exception, proposals for 100% affordable housing schemes on sites immediately adjacent to development boundaries that form a reasonable extension to the settlement will be granted. Proposals must be for a small scale development, which are proportionate to the size of the settlement, unless it can be clearly demonstrated that there is a demonstrable requirement for a larger site, with priority, where it is appropriate, given to suitable previously developed land."

The application site is located towards the northern part of the Benllech. The north west part of the development boundary is staggered with no distinctive pattern to the boundary. The application site is considered a reasonable extension to the settlement since the site would only extend the built form towards the current extent of the development boundary around the property of Mynachlog Bach which lies to the South West of the application site. It is considered that the site will not unacceptable intrude and encroach further into the countryside than the general exiting form of development. The application site is considered proportionate to size of the settlement of Benllech, which is classed as a Local Service Centre with the JLDP, the second highest tier settlement category of Anglesey.

Policy TAI 16 also states that, if local need has been proven, as an exception to the usual housing policies, schemes for a 100% affordable housing could be suitable on such a site as long as the units cannot be reasonably be delivered within a reasonable timescale on a market site inside the development boundary that includes a requirement for affordable housing. It has to be ensured that all the units are affordable and that there is a local need for them.

The indicative supply for Benllech (including a slippage allowance of 10%) was for 90 units over the plan period. In the period 2011 to 2020 a total of 109 units have been completed within Benllech with a further 36 units in the landbank at April 2020 all of these units are on windfall sites(this 36 units includes the recently approved application (FPL/2019/204) to build 27 affordable dwellings at Ponc y Rhedyn in Benllech). This means that Benllech has achieved its windfall provision.

The Plan's Monitoring Framework will consider the number of units that are completed annually in order to determine if the Plan is achieving the housing requirement. Annual monitoring will also allow the Councils to determine what type of sites will supply housing i.e designation or windfall sites. The focus will be on the units completed rather than permissions. As well as this, the Monitoring Framework will try to assess if the Plan's Settlement Strategy is being achieved. This indicator looks at housing consents. Policy PS 17 in the Plan states that 22% of the Plan's housing growth will be located within the Local Service Centres. The indicative growth level (including 10% slippage) for Local Service Centres is 1754 units. 665 units were completed between 2011 and 2019 in all Local Service Centres and that 518 were in the land bank. This means that there is a current shortfall of 571 units. Currently, therefore, the approval of this site can be supported by the expected provision within the Local Service Centres category.

In terms of meeting a 'local need', the same definition applies as what is stipulated for the proposed affordable unit located within the boundary. The definition of who can live in these units are therefore very specific. Whilst it is noted in the information submitted with the planning application that all the units will be managed by Clwyd Alun Housing Association, it has been confirmed by the Housing Service there is a need for the units being proposed. The assessment includes a Housing Needs Survey and the consideration of other planning applications, including the proposal for the erection of 27 affordable dwellings at Ponc Y Rhedyn, Benllech. The Housing Service have confirmed there is a need for the affordable units being proposed at both application sites. The Housing Service has also confirmed, outside Benllech there is a large demand for social and affordable housing in the Lligwy Electoral Ward.

The proposal is therefore appropriate in terms of the fact that all the units proposed on the part of the site outside the boundary are affordable. It is also necessary to establish there is a genuine need for these units and that this cannot be met within the boundary of Benllech as noted in Policy TAI 16. If the need for

these units have not been suitably justified, the proposal, in terms of the units located outside the development boundary, would be contrary to JLDP as it would provide new houses in the countryside without the relevant justification.

As such, Policy TAI 16 states the requirement to demonstrate that affordable housing to meet a proven local need cannot be reasonably be delivered within a reasonable timescale on a market site inside the development boundary that includes a requirement for affordable housing.

The applicant together with the policy, housing and property section have provided comments with respect to whether or not affordable housing cannot be reasonably be delivered within a reasonable timescale on a market site inside the development boundary.

The allocated housing site (T32) within Benllech would provide 12 residential units and would provide 4 number of affordable units. The site is owned by the Local Authority and there are no immediate plans to develop the site within the immediate future. It is therefore considered that the allocated housing site will not be delivered in a reasonable timescale. In addition, it considered that Topic Paper 6: Urban Capacity Study (February 2015) has not identified significant development opportunities with the settlement boundary of Benllech. The agent has also provided information confirming that there are no dwellinghouses within Benllech that could be considered as being at an affordable price. The Housing Section have confirmed this point.

It is considered there are only limited opportunities to meet any identified need in the settlement within a reasonable timescale. An application for 6 residential apartments has recently been refused which would have provided 2 affordable units. In light of this evidence and the lack of previous affordable units being delivered within the settlement the policy and housing section are of the opinion that the exception site will help to meet an identified need.

With respect to the viability and deliverability of the site, it is considered that the site is on the 'Reserve and Potential' list of the Council's Program Delivery Plan (PDP). The Housing Service also proposed to fund the proposed development through a Social Housing Grant within the next 5 years. It is therefore considered there is a high element of certainty that this site will be brought forward within a reasonable timescale and consideration has been given towards its viability.

Candidate Site

The application site was offered as a candidate site under the Anglesey and Gwynedd Joint Local Development Plan for residential development (reference number SP146). The purpose of the candidate sites was to identify suitable site as housing allocations within the Plan. The comments made by the planning policy unit relating to the site (included within Topic Paper 1B: Assessing the Candidate Sites (March 2016)) raised issues with respect to highway safety, surface water issues, that the site is located within the AONB and is situated on Grade 3 Agricultural Land. All these issues will be assessed later within the report.

The topic paper also suggest that since the land is located within the AONB, other sites were available as a housing allocation. Policy TAI 16 does not require consideration of other potential exception sites on locations immediately adjacent to the settlement boundary only for possible alternative sites within the boundary. As previously noted, it not considered that the allocated site will be delivered in a reasonable timescale.

Policy TAI 8 – Appropriate Housing Mix

The proposed development offers a mixture of single and two storey dwellinghouses which can accommodate various number of bedrooms and occupants. Policy TAI 8 'Appropriate Housing Mix' seeks to ensure that all new residential development contributes to improving the balance of housing and meets the identified needs of the whole community.

Regard is given to the Local Housing Market Assessment (LHMA), Council Housing Register and Tai Teg Register to assess the suitability of the mix of housing in terms of both type and tenure proposed on development sites to redress an identified imbalance in a local housing market. The Housing Service have confirmed that the housing mix being proposed is acceptable.

Policy PS 1 - Welsh Language and Culture

Given that the application is a large scale housing development (defined as 5 or more units within Local Service Centres in the Maintaining and Creating Distinctive and Sustainable Communities' SPG) on an unexpected windfall site then a Welsh Language Impact Assessment is required in line with policy PS1 of the JLDP. It is noted that such an assessment has been submitted with the application which concludes that the impact upon the Welsh Language will be comparatively low.

Policy ISA 5 – Provision of Open Spaces in New Housing Developments

As this is a development of 17 dwelling houses it triggers Policy ISA 5, which states that: "New housing proposals for 10 or more dwellings, in areas where existing open space cannot meet the needs of the proposed housing development, will be expected to provide suitable provision of open spaces in accordance with the Fields in Trust (FiT) benchmark standards of 2.4 hectares per 1000 population."

The Open Spaces in New Residential Developments Supplementary Planning Guidance (SPG) (March 2019) states that the benchmark standard proposed by the FiT consists of a minimum 2.4 hectares per 1000 population.

The Open Space Assessment undertaken by the Joint Planning Policy Service identified a shortfall of open space in all of the above categories. As part of the application the applicant is providing 645m² public open space which more than meets the informal play space element of the FiT categories but does not propose to place any play equipment on the site.

Policy ISA5 does acknowledge that in some circumstances on site provision may not be feasible. In such cases, the Council will seek to negotiate a planning obligation under Section 106 of the Town and Country Planning Act 1990. This obligation enables developers to make a contribution towards the provision of suitable off site play space in lieu of direct provision within the development site where there are identifiable and appropriate opportunities for providing new play space.

The calculation of costs is based on (i) FiT standards (which identify a level of provision per 1,000 population), and (ii) likely basic costs for the provision of open space provision.

New F	Provision from new development: Outdoor Sport = 564.16m ² Children's Informal Play Space = no financial contribution required as this is being provided on site Children's Equipped Play Space = 88.16m ²
There	fore, based on costs for provision the commuted sum required are highlighted:
	Outdoor Sport = £6595.03 Children Equipped Play Space = £3349.20 Total Contribution = £9944.23

Infrastructure Policy

Policy ISA 1 seeks adequate infrastructure capacity and where this is not provided by a service or infrastructure company, this must be funded by the proposal. Specifically for this type of development consideration is given to the capacity within local schools to accommodate the anticipated number of children on the site. It is also important to consider the effect of the proposed development on the capacity of local schools. The cumulative impact of other developments in the schools' catchment areas

is also taken into account when assessing whether an education contribution should be made. The Lifelong Learning Department of Anglesey Council have confirmed that no commuted sum is required in this instance.

Agricultural Land

The proposed site lies on Grade 3b Agricultural Land which is classified as moderate quality'. Criterion 6 of Strategic Policy PS6 (Alleviating and Adapting to the Effects of Climate Change) notes that proposals must give full consideration to protecting the best and most versatile agricultural land. Best and most versatile (BMV) agricultural land is defined in Planning Policy Wales as Grades 1, 2 and 3a, this is excellent to good quality land which is able to best deliver the food and non-food crops. Since this site lies on Grade 3b land criterion 6 of Policy PS 6 is not applicable with this application.

Character of the area:

At its core, one of the most fundamental consideration is whether this residential development is acceptable in respect of its design and layout is whether it can comply with the provisions of the JLDP and whether there are any other material considerations which must be taken into account. Policy PCYFF2, PCYFF3 and PCYFF4 are the primary consideration in assisting the proposal from this aspect.

The development is located adjoining the settlement of Benllech. Within this context, achieving the correct design and appearance is important and it is noted that a mixture of development are located within the vicinity. These include a mixture of single and two storey dwelling of various designs.

The proposed dwellings are considered acceptable in terms of their impact on the townscape which will acceptably integrate into the surrounding area. The proposed development includes a mixture of detached and semi-detached properties includes single and two storey dwellinghouses. It is considered that the proposed development will not harm the character of the area and reflect the relatively dense residential pattern of development within the immediate locality.

Effect upon the amenities of neighbouring properties:

The impact of the proposal, in particular upon the amenity of nearby land users should be considered in accordance with the criteria as set out in Policy PCYFF2 of the JLDP. Specific consideration should be given to subsection 6 which stipulates that planning permission should be refused if the proposed development would have an adverse impact on the health, safety or amenity of occupier of local residence or other land and property users.

Regard has been given in terms of overlooking / loss of privacy and the effect on the outlook of adjacent residential properties. As previously noted, the application will be served from the Craig y Don and Cherry Tree Close residential estates. Existing dwellinghouses are located along the northern and eastern boundary. Dwellinghouses are also located to the south, however agricultural land is located between these existing units and the application site. No significant difference in level is proposed as part of the development.

Plots 11, 12, 13, 14, 15, 16 and 17 all adjoin the eastern boundary and therefore careful consideration is given to the amenities of the dwellinghouses located at Craig Y Don.

The Supplementary Planning Guidance (Design for the Urban and Rural Environment) requires a distance of 2.5 meters between dwellinghouses and boundaries. All of these dwellinghouses exceeds this distance, the shortest distance between plot 17 and the nearest exiting dwellinghouse being approximately 11 meters.

The Supplementary Planning Guidance (Design for the Urban and Rural Environment) SPG also requires a distance of 15 meters between secondary windows. The nearest proposed secondary window to an existing secondary window is at a distance of approximately 22 meters. This exceeds the guidance

distance. In addition, a 1.8 high fence is proposed along the eastern boundary which will further aid against the impact upon the amenity of neighbouring properties.

Plot 1 also adjoins the eastern boundary and therefore careful consideration is given to the amenities of the dwellinghouses located at the Cherry Tree Close Estate. There is a distance of approximately 19 meters between the closest exiting dwelling at Cherry Tree Close and the dwellinghouse at Plot 1.

A bedroom window is located on the eastern elevation of Plot 1 which is approximately 23 meters from the nearest dwelling house. A maximum distance of 15 meters is required within the SPG between secondary windows. The dwelling house is in compliance with guidance distances within the SPG. In addition, a 1.8 meter high green screen fence will be located along the eastern boundary.

Dwellinghouses are also located to the north and south part of the application. However, given the ample distance between the proposed units and the existing dwellinghouses together with position of an open space and agricultural land between the units, it is not considered the proposed development will have an unacceptable impact upon the amenities of those properties.

It is not considered that the proposed development will have a detrimental impact upon the nearby dwellinghouses or future occupants of the proposed affordable units. Conditions will be attached to any permission to including measures to mitigate against the impact during the construction phase.

Local Highways Authority:

The application site will be accessed the application from the both the Craig y Don and Cherry Tree Close residential estates. Estate roads will be constructed at the application site to serve the proposed dwellinghouses.

The Local Highways Authority have assessed the application and are satisfied with the proposed development subject to conditions which are proposed as part of their recommendation.

Drainage:

Indicative drainage plans and a drainage strategy has been submitted as part of the application.

The proposed development will require sustainable drainage to manage on-site surface water. Surface water drainage systems must be designed and built in accordance with mandatory standards for sustainable drainage published by Welsh Ministers.

Due to the size and nature of the development it will be necessary to provide an application to the SAB for approval prior to the commencement of the building work. Notwithstanding the SAB approval, a condition will also be attached to any planning permission to ensure that the proposed development will be made satisfactory in term of drainage and its impact upon the Wildlife Site.

Ecology:

The application site is located within a designated Local Wildfie Site, Cors Efail Newydd. The Cors Efail Newydd Wildlife Site was identified by North Wales Wildlife Trust and later formally designated as a local designation as part of the JLDP being classes as a 'naturalness'. A preliminary Ecological Appraisal has been submitted with the application.

Policy AMG 6 of the JLDP ensures that proposals that are likely to cause direct or indirect significant harm to Wildlife Sites will be refused, unless it can be proven that there is an overriding social, environmental and/or economic need for the development, and that there is no other suitable site that would avoid having a detrimental impact on sites of local nature conservation value or local geological importance. If a development is granted, it will be necessary to ensure that here are appropriate mitigation measured in place.

The Wildlife Site is approximately 57,959 square meters. The part of the application site which is located within the Wildlife Site is 7.847 metres square, approximately 13.5%.

The wildlife site is not currently being managed, and as such losing quality. Following undertaking surveys of the land, some areas of the Local Wildlife Site which will to be lost to the proposed development were found of being lesser ecological interest and the likelihood of any rare species in this area is certainly low. The remaining part of the Wildlife Site is more of a marshy grassland with more potential than the area of land subject to the application.

The Local Authority have no power available to enforce any retention or management of the site and as such the Wildlife Site may continue to deteriorate without any intervention. Although a relatively small proportion of the wildlife Site will be lost as part of the residential development, significant mitigation and enhancement measures in terms of management action and prescriptions for the lifetime of the development are being proposed which are suitable to form the basis of long term Conservation Plan. These measures include managing willows, conservation grazing and effective monitoring by vegetation surveys and reports.

As previously noted there is an identified need in Benllech for affordable dwellinghouses with no alternative sites within the development boundary which can be delivered in a reasonable timescale to address the need. Given due weight to this fact together with the mitigation and enhancement measures being proposed which will improve the un managed Wildlife Site, on balance it is considered there is an overriding social need for the proposed development. In addition, surface water from the proposed development will be directed in a controlled rate to an existing watercourse within the Wildlife Site. This will increase the wetness of the Wildlife Site which would be favourable to the ecological status of the site. There are currently no other sites for similar development therefore it is considered there is no other suitable available site that would avoid having a detrimental impact on sites of local nature conservation value or local geological importance.

Although outline management measures have been submitted, a full and comprehensive management plan to ensure appropriate mitigation and enhancement measures will be secured through a legal agreement to ensure that the works are carried out throughout the lifetime of the development.

Area of Outstanding Natural Beauty (AONB):

The application is located within the designated AONB. Policy AMG 1 of the JLDP ensures that proposal within or affecting the setting and / or significant views into and out of the AONB must, whether appropriate, have regard to the AONB Management Plan.

The primary objective for designating AONBs is to conserve and enhance the natural beauty of the landscape. It is crucial that any development schemes that affect the AONB or its setting favours the safeguarding of an area's natural beauty.

Policy PS 19 states that the Council will manage development so as to conserve and where appropriate enhance the Plan area's distinctive natural environment, countryside and coastline, and proposals that have a significant adverse effect on them will be refused unless the need for and benefits of the development in that location clearly outweighs the value of the site or area and national policy protection for that site and area in question.

As the site lies adjacent to the settlement with limited views from public viewpoints and where views are available, the propose development would be seen in the context of existing dwellings. Consequently it is considered that there would be a neutral effect on natural beauty as perceived from the main highway and Public Rights of Way (PRoW), conserving this characteristic of the AONB in relation to these views. A short portion of low hedgerow will be removed and although it provides limited screening, it will be replaced in a suitable landscaping scheme.

It is considered there would be neutral effects on natural beauty from the proposal due to the lower sensitivity of the inward views - screening off-site would be unaffected. It is considered that appropriate details of the externally visible elevations and landscaping on the boundary (secured through conditions) would ensure greater conformity with AONB requirements.

The AONB is currently bounded by residential curtilages. The existing dwellings are predominantly white in colour, whilst the proposed dwelling are a darker colour. It is considered that the darker colour of brick, windows and door included within the new proposed dwelling could provide a better and more sympathetic edge of the settlement in comparison to the existing form of development. It is also considered that adequate landscaping of the boundary will aid mitigate against the proposed development and provide an improved and enhance new defined boundary between the built form of development and the open countryside. It is considered that the new boundary will create a clear definitive edge around the new development which will make it tougher to encroach further into the AONB.

Other matters:

Consultees including Gwynedd Archaeological, Drainage / Welsh Water, Natural Resources for Wales, Environmental Health have all provided comments with respect to the proposed development. Conditions will be attached to the permission accordingly.

Conclusion

The application is acceptable in policy terms and will provide affordable housing within Benllech. Although the application is located within a Wildlife Site and the Area of Outstanding Natural Beauty, on balance and given due consideration to the mitigation and enhancement measures being proposed it is considered that the proposed development is acceptable and will deliver an identified need of affordable dwellinghouses in Benllech which cannot be delivered on other sites within the development boundary.

The details with respect to highway matters have been assessed and considered acceptable. Given due consideration to distances between existing properties and the character of the area, the proposal is considered acceptable subject to conditions and will not detrimental harm the amenities currently enjoyed by the occupants of the surrounding properties or future occupiers to such a degree as to warrant refusal of the application.

Recommendation

Permit the application subject to conditions and a section 106 agreement to include the affordable housing, ecological enhancement measures and contribution towards open space.

(01) The development shall begin not later than five years from the date of this decision.

Reason: To comply with the requirements of Section 91(1) of the Town and Country Planning Act 1990 (as amended).

(02) The development hereby permitted shall be carried out in strict conformity with the details shown on the plans below, contained in the form of application and in any other documents		
planning permission.		
□ Location Plan 18-226-SP-01 Rev B		
☐ Gable Elevation – 4B6P-404 Rev C		
☐ Gable Elevation – 4B6P-403 Rev B		
☐ Rear Elevation – 4B6P-402 Rev B		
☐ Front Elevation – 4B6P-401 Rev C		
☐ First Floor Plan – 4B6P-202 Rev B		
☐ Ground Floor Plan – 4b6p-201 Rev B		

Ш	Roof Plan – 4B6P-203 Rev C
_	First Floor Plan – 4B6P-102 Rev B
	Ground Floor Plan – 4B6P-101 Rev B
	Gable Elevation 2 – 3B5P-404 Rev C
	Gable Elevation 3B5P-403 Rev C
	Rear Elevation – 3B5P-402 Rev C
	Front Elevation – 3B5P-401 Rev C
	First Floor – 3B5P-202 Rev C
	Ground Floor – 3B5P-201 Rev C
	Roof Plan – 3B5P-203 Rev C
	First Floor – 3B5P-102 Rev C
	Ground Floor – 3b5p-101 Rev C
	Gable Elevation 2 – 3B5PDC-404 Rev B
	Gable Elevation – 3B5PDC-403 Rev A
	Rear Elevation – 3B5PDC-402 Rev B
	Front Elevation – 3B5PDC-401 Rev A
	First Floor Plan- 3B5PDC-202 - Rev B
	Ground Floor Plan – 3B5PDC-201 – Rev B
	Roof Plan – 3B5DC-103 Rev B
	First Floor Plan - 3B5PDC-102 Rev B
	Ground Floor Plan 3B5PDC-101 Rev B
	Side Elevation – 3B5PB-404 Rev B
	Rear Elevation – 3B5PB-403 – Rev B
	Side Elevation – 3B5PB-402 Rev A
	Front Elevation – 3B5PB-401 Rev B
	Ground Floor Plan – 3B5PB-201 Rev A
	Roof Plan – 3B5PB-102 Rev B
	Ground Floor Plan – 3B5PB-101 Reb B
_	Gable Elevation – 2B4P-404 Rev C
	Gable Elevation – 2B4P-403 Rev C
	Rear Elevation – 2B4P-402 Reb B
	Front Elevation – 2B4P-401 Rev B
	First Floor Plan – 2B4P-202 Rev C
	Ground Floor Plan – 2B4P-201 Rev C
	Roof Plan – 2B4P-103 Rev C
	First Floor Plan – 2B4P-102 Rev C
	Ground Floor Plan – 2B4P-101 Rev C
	Proposed Site Layout Overall Masterplan – 18C226-SP03-1 Rev F
	Proposed Site Layout – 18-226-SP03-2 Rev F
	Proposed Site Layout (Sheet 2) – 18-226-SP03-3 – Rev F
	Proposed Site Layout Landscape and External Works – Sheet 1 – 18-226-SP04-1 Rev E
	Proposed Site Layout Landscape and External Works – Sheet 2 – 18-226-SP03-3 Rev E

Reason: To ensure that the development is implemented in accord with the approved details.

(03) Construction works shall only be carried out between the hours of 08:00 - 18:00 Monday to Friday and 08:00 - 13:00 on Saturday. No works shall be carried out on Sunday or Bank Holidays.

Reason: In the interest of residential amenity

(04) If, during development, contamination not previously identified is found to be present at the site then no further development shall be carried out until the developer has submitted to and obtained written approval from the local planning authority for, a remediation strategy detailing how this unsuspected contamination shall be dealt with.

Reason: To prevent pollution to the water environment.

(05) Prior to the construction of the dwellings hereby approved details of the materials to be used in the construction of the external surfaces of the dwellings shall be submitted to and approved in writing by the local planning authority. Development shall be carried out in accordance with the approved details.

Reason: to ensure better integration of the proposal on the AONB boundary as required in PCYFF 3, PCYFF 4 and AMG 1

(06) All planting in the approved details of landscaping (contained in Landscape and External Works plans 18-226-SP03-3 Revision E and 18-226-SP04-1 Revision E) shall be carried out in the first planting seasons following the use of the site or the completion of the development, whichever is the sooner; and any trees or plants which within a period of 5 years from the completion of the development die, are removed or become seriously damaged or diseased shall be replaced in the next planting season with others of similar size and species.

Reason: to ensure establishment of planting proposed on the AONB boundary as required in PCYFF 4 and AMG 1

(07) No development shall commence until full details for reasonable avoidance measures (RAMS) for various protected species as outlined with the Preliminary Ecological Appraisal (Etive Ecology Ltd) is submitted to and approved in writing by the Local Planning Authority. Development shall thereafter be completed in accordance with the approved detail.

Reason: In the interest of protected species.

- (08) a) No development (including topsoil strip or other groundworks) shall take place until a specification for a programme of archaeological work has been submitted to and approved in writing by the Local Planning Authority. The development shall be carried out and all archaeological work completed in strict accordance with the approved details.
- b) A detailed report on the archaeological work, as required by condition (a), shall be submitted to and approved in writing by the Local Planning Authority within six months of the completion of the archaeological fieldwork.

Reasons: 1) To ensure the implementation of an appropriate programme of archaeological mitigation in accordance with the requirements of Planning Policy Wales 2018 and TAN24: The Historic Environment.

- 2) To ensure that the work will comply with Management of Archaeological Projects (MAP2) and the Standards and Guidance of the Chartered Institute for Archaeologists (ClfA).
- (09) The proposed 1.8 meter-high fence as and as delineated on the submitted plan (dawning reference Proposed Site Layout 18-226-SP03-2 Rev F & 18-226-SP03-3 Rev F) shall be erected before the units hereby approved are occupied. The fencing shall not be removed at any time. If the fencing needs to be replaced/changed for whatever reason the replacement shall be of the same height and type and in the same position.

Reason: In the interest of residential amenity

(10) The access shall be laid out and constructed strictly in accordance with the submitted plan before any of the dwellings are occupied and thereafter shall be retained and kept free from permanent obstruction and used only for access purposes.

Reason: In order to minimise danger, obstruction and inconvenience to users of the highway and of the access.

(11) The estate road(s) and its access shall be designed and constructed in accordance with 'Technical Requirements for Estate Roads in Anglesey' (copies of this document are available free on request from the local planning authority).

Reason: In order to minimise danger, obstruction and inconvenience to users of the highway and of the access.

(12) The estate road(s) shall be kerbed and the carriageway and footways finally surfaced and lighted before the last dwelling on the estate is occupied or within 2 years of the commencement of the work on the application site whichever is the sooner.

Reason: In order to minimise danger, obstruction and inconvenience to users of the highway and of the access.

(13) The car parking accommodation shall be completed in full accordance with the details as submitted before the use hereby permitted is commenced and thereafter retained solely for those purposes.

Reason: In order to minimise danger, obstruction and inconvenience to users of the highway and of the access.

(14) No development shall commence until measures are in place to secure the future maintenance of the access and estate roads in accordance with details previously submitted and approved in writing by the local planning authority. The management and maintenance plan for the lifetime of the development shall include the arrangements to secure the operation of the scheme throughout its lifetime.

Reason: In order to minimise danger, obstruction and inconvenience to users of the highway and of the access.

- (15) No development shall commence until plans are submitted and approved by the Planning Authority showing details of the following:
- o longitudinal and cross sections through the estate roads showing the proposed road levels relative to the existing ground levels and proposed garage floor levels.
- \circ the surface water drainage and means of disposal including the position of gullies, pipe diameters, design data and outfall.
- o the location and the type of street lighting furniture.

The development shall thereafter be carried out in accordance with the approved detail.

Reason: In order to minimise danger, obstruction and inconvenience to users of the highway and of the access.

(16) No surface water from the within the curtilage of the site to discharge onto the county highway. No development shall commence until full design details for the drainage of the site have been submitted to and approved by the Local Planning Authority. No dwelling shall be occupied until the approved scheme has been implemented in full and to the written satisfaction of the Local Planning Authority.

Reason: In order to minimise danger, obstruction and inconvenience to users of the highway and of the access.

- (17) The commencement of the development shall not take place until there has been submitted to and approved in writing by the Local Planning Authority, a Construction Traffic Management Plan (CTMP). The CTMP shall include;
- (i) The routing to and from the site of construction vehicles, plant and deliveries.
- (ii) The type size and weight of construction and delivery vehicles to be used in connection with the construction of the development, having regard to the geometry, width, alignment and structural condition of the highway network along the access route to the site:
- (iii) The timing and frequency of construction and delivery vehicles to be used in connection with the development, having regard to minimising the effect on sensitive parts of the highway network and construction routes to the site, including regard for sensitive receptors e.g. schools and network constraints;
- (v) Measures to minimise and mitigate the risk to road users in particular non-motorised users;
- (vi) The arrangements to be made for on-site parking for personnel working on the Site and for visitors:
- (vii) The arrangements for loading and unloading and the storage of plant and materials;
- (viii) Details of measures to be implemented to prevent mud and debris from contaminating the adjacent highway network:

The construction of the development shall be completed in accordance with the approved plan.

Reason: To ensure reasonable and proper control is exercised over construction traffic and construction activities in the interests of highway safety.

(18) No development shall commence until a drainage scheme for the site has been submitted to and approved in writing by the local planning authority. The scheme shall provide for the disposal of foul, surface and land water, include an assessment of the potential to dispose of surface and land water by sustainable means and a maintenance and management plan for the sustainable drainage scheme and its impact upon the Cors Efail Newydd, Local Widlife Site. Thereafter the scheme shall be implemented in accordance with the approved details prior to the occupation of the development and no further foul water, surface water and land drainage shall be allowed to connect directly or indirectly with the public sewerage system.

Reason: To prevent hydraulic overloading of the public sewerage system, to protect the health and safety of existing residents and ensure no pollution of or detriment to the environment.

(19) Notwithstanding the provisions of the Town and Country Planning (General Permitted Development) (Amendment) (Wales) Order 2013 (or any Order revoking or re-enacting that Order), the development permitted by Classes A, B, E and F of Part 1 of Schedule 2 are hereby excluded.

Reason: In the interests of amenity

In addition the Head of Service be authorised to add to, remove or amend/vary any condition(s) before the issuing of the planning permission, providing that such changes do not affect the nature or go to the heart of the permission/development.

Application Reference: DEM/2020/4

Applicant: Head of Highways, Waste and Property

Description: Application to determine whether prior approval is required for the demolition of the former

school at

Site Address: Newborough Primary School, Newborough



Report of Head of Regulation and Economic Development Service (David Pryce Jones)

Recommendation: Permission Required

Reason for Reporting to Committee

The application is submitted by the council on council owned land.

Proposal and Site

The application is made for the demolition of the former Newborough Primary School school which is now closed. There are existing residential properties in close proximity to the south and west.

The application is accompanied by a construction phase health and safety plan which provides details of demolition including asbestos removal.

Key Issues

The acceptability of the method of demolition and any proposed restoration of the site.

Policies

Joint Local Development Plan

Anglesey and Gwynedd Joint Local Development Plan

PCYFF2 Development Criteria
PCYFF3 Design and Place Shaping
AMG 5 Local Biodiversity Conservation

Circular 31/95 Planning Controls over Demolition

Technical Advice Note 5 Nature Conservation and Planning

Response to Consultation and Publicity

Cynghorydd Peter Rogers: No observations at the time of writing. Cynghorydd Bryan Owen: No observations at the time of writing.

Priffyrdd a Trafnidiaeth / Highways and Transportation: No observations at the time of writing.

Ymgynghorydd Ecolegol ac Amgylcheddol / Ecological and Environmental Advisor: No observations at

the time of writing.

lechyd yr Amgylchedd / Environmental Health: No observations at the time of writing. Cyngor Bro Rhosyr Community Council: No observations at the time of writing.

Relevant Planning History

No material planning history.

Main Planning Considerations

The application is made under the Town and Country Planning (General Permitted Development) Order 1995 "Order" for the demolition of the buildings described earlier in this report. Under the Order the demolition of buildings does not require planning permission (termed permitted development) subject to the developer first applying to the Local Planning to confirm whether their prior approval is required in respect of the method of demolition and any restoration of the site. Under this process the Local Planning Authority are afforded a 28 day period to confirm whether their prior approval will be required for the method of demolition and the restoration of the site. If prior approval of any of these details is required the Local Planning Authority then have 8 weeks from the receipt of the required details of demolition or restoration if they are acceptable. The 28 day period for this application will expire before the date of the October Planning Committee and a recommendation on whether prior approval is required will thus need to be issued before the matter is considered by the planning committee taking into account comments of consultees which are awaited at the time of writing.

Conclusion

An update on whether the prior approval the method of demolition and any restoration of the site. Given that the application is not for instance accompanied by an ecological survey it is anticipated that prior approval will be required.

Recommendation

That the prior approval of the Local Planning Authority will be required.

A separate consent will also be required by the council's Building Control department in respect of the demolition of the buildings.

In addition the Head of Service be authorised to add to, remove or amend/vary any condition(s) before the issuing of the planning permission, providing that such changes do not affect the nature or go to the heart of the permission/development.

Planning Committee: 07/10/2020

Application Reference: 47C151B

Applicant: Ms Stephanie Booth

Description: Full application for the erection of six 5 meter high floodlights for the manege at

Site Address: Ty'n Ffordd, Elim



Report of Head of Regulation and Economic Development Service (Owain Hughes)

Recommendation: Permit

Reason for Reporting to Committee

The application has been called in by the Local Councillor due to concerns from the proposed lighting to the nearby residential dwellings.

Proposal and Site

The site is at Elim hamlet (East of Llanddeusant village). The development is for the erection of six 5 metre high floodlights to the existing manage.

Key Issues

The key planning issues are whether the proposed development complies with the relevant planning policies and whether the proposed development may effect any neighbouring properties and the Dark Skies.

Policies

Joint Local Development Plan

Policy PCYFF 3: Design and Place Shaping Policy PCYFF 2: Development Criteria Technical Advice Note 12: Design (2016)

Planning Policy Wales (Edition 10, December 2018)

Supplementary Planning Guidance - Design Guide for the Urban and Rural Environment (2008)

Response to Consultation and Publicity

Consultee	Response
Swyddog Llwybrau Troed / Footpaths Officer	No comments
Cynghorydd John Griffith	Call in.
Cynghorydd Kenneth P. Hughes	No response
Cynghorydd Llinos Medi Huws	No response
Cyngor Cymuned Tref Alaw Community Council	Comments - there is no impact assessment on light pollution created by the installation on the wider area / community. The impact assessment should review the potential for light pollution in an otherwise non lit area and specifically the impact this may have upon ecology and wildlife in the area. What provision will be put in place to safeguard the facility to ensure that it is for private use only.
Ymgynghorydd Ecolegol ac Amgylcheddol / Ecological and Environmental Advisor	Comments - Use of lights would have to be conditioned to be restricted to November - end February only.
lechyd yr Amgylchedd / Environmental Health	No observations following additional information. Conditions should be imposed on the decision notice to ensure that the proposed lighting will not impact any residential properties.
Ymgynghorydd Treftadaeth / Heritage Advisor	The proposal would not significantly impact on the nearby Listed Building or its setting.
Ymgynghorydd Tirwedd / Landscape Advisor	The proposal foes not have any effects in relation to landscape focused policies PCYFF 4 and AMG 3

The application was publicised by the placing of a notice near the site, the serving of personal notifications on the owners of neighbouring properties and placing an advert in the local newspaper due to a public footpath in the vicinity. The latest date for the receipt of representations was the 08/07/2020. At the time of writing this report, the department had received a number of representations from neighbouring residents. One of these properties later on withdrew their objections.

Their main concerns were:

- Light Pollution
- Noise Impact
- Loss of Privacy
- Proposal would impact the surrounding natural beauty
- Impact on the Dark Skies
- · Time restrictions
- Impact on home values
- Increase in traffic

The above concerns will be address within the main report section.

Relevant Planning History

47C151 - Cais llawn ar gyfer codi stablau ar dir yn / Full application for erection of stable block on land at Tyn Ffordd, Elim, Llanddeusant. Approved 05/12/2016.

47C151A - Cais llawn ar gyfer creu manege i defnydd preifat yn unig ar dir yn / Full application for the construction of a manege for private use only on land at Ty'n Ffordd, Elim, Llanddeusant - Approved 26/10/2017

Main Planning Considerations

The proposed development is for the erection of six 5 metre floodlights to the existing manege at Ty'n Ffordd, Elim, Llanddeusant. The existing manege was granted under planning reference 47C151A and during a site visit which was conducted on the 23/10/2017 - this manege was in place and in use.

The purpose of the proposed floodlights is to enable the continued use of the manege during the Winter . It must be emphasised that the manege will continue to be used as a private facility at all times and not for any commercial use whatsoever. Condition (02) of planning application 47C151A refers to this. It must be noted that the application currently under consideration only relates to the erection of 6 floodlights. This application has been presented in light of the fact that the previous application for the manege contained a specific condition which stated that no external lighting should be used for the manege.

With respect to concerns expressed in terms of increased traffic to the site, this application relates to the erection of 6 floodlights only - the use of the manege remains private therefore it is not considered that the proposed development will create any additional increase in traffic volume.

Similarly, with respect to noise pollution the current application relates to the erection of 6 floodlights for a private facility which has already been granted consent. It is not considered that the proposal will have any adverse impact in terms of noise pollution. Concerns with respect to house values are noted but are not considered material to the determination of the current application.

The Authority's Landscape Advisor has been consulted on the proposal and a summary of the response has been provided within Section 3.0 of the report. These comments raise no concerns with respect to the impact which the proposal might have in terms of effects upon the surrounding landscape in terms of planning policies PCYFF 4 and AMG 3 of the Anglesey and Gwynedd Joint Local Development Plan.

In response to comments received from the Public Protection Departments Environmental Health Section the applicant provided additional details which illustrated the LUX plans for the manege as well as the area outside the manege. Upon receiving this information the Environmental Health Section stated that they had 'No Observations'.

The Environmental Health Section confirmed that they cannot refuse the scheme - but rather mitigate the impact of the lighting in order to prevent any potential issues that may arise once the floodlights are in place and operational. Conditions will be imposed on this decision to ensure that the development will not cause light pollution to nearby residential properties or result in any loss of privacy.

The Ecological Advisor raised comments with respect to time restrictions stating that the light shall be used from November to end February in order to minimise any potential impact to surrounding wildlife. This will be conditioned within the decision notice. With respect to hours of operation, suitable conditions will be imposed to ensure that there will be no adverse impact to nearby residential properties and their occupiers. Additional conditions will also be imposed to the decision notice to ensure that the floodlights shall only be used when the manage is in use and shall be turned off when not in use. The hours the floodlight can be used are between 17.00 until 20.00hrs.

In terms of the concerns raised with respect to Dark Skies, the following comments were received:

The area of Elim due to its rural remoteness and low population is a very desirable area to view and appreciate dark skies and therefore any intrusive and obtrusive night lighting will have an adverse effect on the quality of the dark sky. There is also the potential adverse impact on wildlife to consider when installing and operating lighting. If the proposed development is granted planning permission, the following needs to be taken into account to offer as much protection to the dark sky as possible:

- 1) The lighting should be positioned in a way that they are facing down thus causing minimal light spillage.
- 2) A Planning condition that the lighting for the manage should be turned off when not in use.

In line with the above, a further condition will be imposed on the decision notice to ensure that the floodlights will at all times points towards the manege with measures implemented to prevent overspill.

On balance, it is considered that the proposed development complies with the relevant planning policies. It is not considered that the proposed development will impact upon surrounding amenities nor any neighbouring properties to such a degree as to warrant a refusal. It is acknowledged that there are objections to the proposal. These objections have been given detailed consideration as part of the Authority's assessment of matters. However, following further consultation it is considered that suitable conditions can be imposed upon the development to ensure that the proposal can be made acceptable from a land use planning perspective having regard to residential amenity as well as the character of the locality, landscape and ecological issues together with all other material planning considerations.

Conclusion

The proposed development is considered acceptable to the Local Planning Authority.

Recommendation

(01) The development shall begin not later than five years from the date of this decision.

Reason: To comply with the requirements of Section 91(1) of the Town and Country Planning Act 1990 (as amended).

(02) Prior to the commencement of any works for the erection of the floodlights, a 2 metre featherboard fence shall be erected shown along the line marked A-B on the location plan dated 04/04/2018 on the application file. The 2 metre fence shall thereafter be retained for the lifetime of the development. Any replacement fence shall be of the same height and materials and in the same location as that shown A-B on the location plan dated 04/04/20218

Reason: In the interests of amenity

(03) The floodlights shall only be illuminated when the ménage is in use between the 1st of November to 28th of February and between the hours of 17.00 and 20.00 only and at no other times or dates. If the ménage is not used during these hours, the floodlights shall be turned off.

Reason: In the interest of residential and wildlife amenity

(04) Notwithstanding the details and information contained and submitted under planning reference 47C151B, the proposed floodlighting shall be installed and maintained so that the floodlights are shrouded to direct the light emitted downwards so that no light spills outwards and upwards. If the flodlighting needs to be replaced/changed for whatever reason the replacement floodlights shall be of the same height, type, specification and in the same location as those they replace.

Reason: In order to protect the amenities of the neighbouring properties and surrounding landscape

(05) The proposed lighting system shall be installed as per the lighting design report, as submitted for the proposal, Ref RD19001MB dated 18.01.19, and that at no time shall light intrusion into windows of any neighbouring residence, exceed the Light intrusion into windows light limit, of 5 Ev (lux) vertical illuminance, which is the lighting design standard guidance provided by the Institute of Lighting Engineers Environmental Zone 2.

Reason: In the interest of residential amenity.

- (06) The development hereby permitted shall be carried out in strict conformity with the details shown on the plans below, contained in the form of application and in any other documents accompanying such application unless included within any provision of the conditions of this planning permission.
 - Location Plan Dated 04/04/2018
 - Elevation Plan
 - Report APS 20/20 Lighting Solutions Dated 29/01/2020
 - Details of Cree CFL Series
 - Design and Access Statement
 - Report Fitzgerald LUX plan: Project Number RD19001MB Dated 18/01/2019

Reason: To ensure that the development is implemented in accord with the approved details.

The development plan covering Anglesey is the Anglesey and Gwynedd Joint Local Development Plan (2017). The following policies were relevant to the consideration of this application: PCYFF2, PCYFF 3

In addition the Head of Service be authorised to add to, remove or amend/vary any condition(s) before the issuing of the planning permission, providing that such changes do not affect the nature or go to the heart of the permission/development.

Planning Committee: 07/10/2020

Application Reference: FPL/2020/92

Applicant: Mr M Altab

Description: Full application for the creation of 2 parking spaces at

Site Address: 3 Bronallt, Cambria Road, Menai Bridge



Report of Head of Regulation and Economic Development Service (Joanne Roberts)

Recommendation: Permit

Reason for Reporting to Committee

At the request of the Local Member, Councillor Robin Wyn Williams.

Proposal and Site

The proposal involves the formation of 2 parking spaces located to the front of 3 Bronallt, Cambria Road, Menai Bridge.

The application site is located at the western end of Cambria Road within the development boundary of the Local Service Centre of Menai Bridge and within the designated Conservation Area.

Key Issues

The key issues are whether the development is in compliance with local and national planning policies and whether it is acceptable in terms of highway safety and impact upon the character and appearance of the designated conservation area.

Policies

Joint Local Development Plan

Policy PCYFF 2: Development Criteria Policy PCYFF 1: Development Boundaries

Planning Policy Wales (Edition 10, December 2018)

Strategic Policy PS 20: Preserving and where Appropriate Enhancing Heritage Assets

Policy AT 1: Conservation Areas, World Heritage Sites and Registered Historic Landscapes, Parks and

Gardens

Response to Consultation and Publicity

Consultee	Response
Cynghorydd Robin Wyn Williams	Request that the application be referred to the Planning and Orders Committee for determination and objection on the grounds that it will set a precedent for similar developments in the area where parking is a problem. There is local concern regarding the loss of a large section of the pavement fronting Bronallt and the creation of 'private' parking spaces.
Cynghorydd Meirion Jones	No response at the time of writing the report.
Ymgynghorydd Ecolegol ac Amgylcheddol / Ecological and Environmental Advisor	No ecological comments.
Cynghorydd Alun Wyn Mummery	No response at the time of writing the report.
Cyngor Tref Porthaethwy / Menai Bridge Town Council	Strong objection to the removal of pavement thus forcing people to walk on the highway. It will also set a precedent for similar developments in the area.
Priffyrdd a Trafnidiaeth / Highways and Transportation	The highways Authority has no objection to this proposal in principal. The existing footway cannot be extended and therefore any pedestrians using this footway are forced to step out onto the highway in any instance to carry on walking. Having the footway in this location and no parking area is resulting in vehicles being parked adjacent the footway causing additional hazards on the highway as the vehicles are parked along the junction causing vehicles travelling along the highway to manoeuvre around them in an unsatisfactory manner with reduced visibility. The proposal will create space for 2 parked vehicles to be removed from the highway and therefore create a safer space for vehicles to pass with greater forward visibility.

Ymgynghorydd Treftadaeth / Heritage Advisor	The existing boundary walls appear to be in poor condition and are of low architectural or historic interest. Consequently, as the walls do not appear to make a significant contribution to the character and appearance of the Conservation Area their removal may provide an opportunity to enhance the Conservation Area.
---	---

The application was afforded two means of publicity. These were the posting of personal notification letters on the occupiers of the neighbouring properties and the publication of an advert in the local press. The latest date for the receipt of representations was the 10/09/2020. At the time of writing this report, 10 representations had been received and the main points are summarised below:

- The footpath exists for the safety of pedestrians and its removal would force pedestrians to walk in the road to pass / Assessment of the acceptability of the proposal is included in the main planning considerations section below.
- Although traffic speeds are generally low, traffic approaching from the bridge do so around a blind bend. / Noted, however the section of pavement nearest the junction and bend to the front of 1 Bronallt is to remain.
- It is claimed that traffic parked on the road outside 3 Bronallt means that there is only a narrow gap left for vehicles exiting Cambria Road, this is not the case and there is sufficient width. / Assessment of the acceptability of the proposal is included in the main planning considerations section below.
- No notification of the application has been displayed in the area / The application has been publicised in accordance with statutory requirements.
- The front gardens of the property are narrow, entry to the properties will be obstructed by parked cars.
- If allowed, it will set a precedent for similar proposals elsewhere. / Assessment of the acceptability of the proposal is included in the main planning considerations section below.
- It has been implied that the pavement is in disputed ownership, if this is the case how can there
 be grounds for a planning application / Ownership of the pavement is unknown, not in dispute. In
 any case issues relating to ownership are not material to the assessment and determination of
 planning applications provided that statutory requirements have been met. In this case the
 applicant/agent has provided the appropriate ownership certificate and placed an advertisement
 in the press.

Relevant Planning History

FPL/2019/101 - Full application for the subdivision of the existing dwelling into two dwellings together alterations and extensions which includes balconies at - 3 Bronallt, Porthaethwy/Menai Bridge - Permit 03/10/2019

VAR/2020/34 - Application under Section 73a for the variation of condition (04) (Approved Plans) of planning permission reference FPL/2019/101 (Subdivision of dwelling) so as to form an inclined parapet to the front elevation of the existing flat roof in lieu of the gable extension previously approved at 3 Bronallt, Porthaethwy/Menai Bridge - Permit 25/08/2020

Main Planning Considerations

The application is submitted for the creation of 2 parking spaces to the front of 3 Bronallt, Cambria Road, Menai Bridge.

Policy PCYFF 1 of the Joint Local Development Plan states that proposals within development boundaries will be approved in accordance with other policies and proposals of the plan, national planning policies and other material planning considerations.

The application site is located within the development boundary of the Local Service Centre of Menai Bridge and therefore accords with the provisions of policy PCYFF 1.

Policy PCYFF 2 requires that proposals demonstrate compliance with relevant development plan policies and national planning policy and guidance.

There is no off-street parking associated with the property and vehicles currently park on the highway to the front of the dwellings.

The provision of the parking area is acceptable in principle and it is therefore a question of whether the proposal is acceptable in relation to highway considerations and impacts upon the character and appearance of the designated Conservation Area.

The highways department have been consulted on the proposal and have raised no objection noting that the existing footway cannot be extended and that pedestrians are therefore forced to step out onto the highway to continue walking. They further note that the presence of the footway in this location with no dedicated parking provision means that vehicles are parked on the highway adjacent to the footway causing additional hazards on the highway as vehicles are parked along the junction between Cambria Road and New Street causing vehicles travelling along the highway to manoeuvre around them in an unsatisfactory manner with reduced visibility.

The proposal will to create space for 2 parked vehicles to be removed from the highway and therefore create an overall safer space for vehicles to pass with greater forward visibility.

The highways department have also highlighted that notwithstanding that the footway is not within the ownership of the local authority it is nevertheless adopted by the highway authority and consequently if permission is granted the applicant will need to apply the Welsh Government for a Stopping Up Order under Section 247 of the Town and Country Planning Act 1990. When an order has been made and the rights of the highway abolished, the land will return to the owner, whoever that may be. If no owner can be recognised, it will more than likely transfer under 'ad medium filum'. The ad medium filum rule is a rebuttable boundary presumption that an owner of land which abuts either a public or private highway, or a non-tidal river or stream also owns the soil of a highway, or the bed or a river or stream, up to the centre or mid point.

The objections to the loss of a section of the footway are noted, however this is a relatively short section of isolated footway and is in fact the only section of pedestrian footway along the entire length of Cambria Road. Traffic speeds in the area are low, particularly on the approach to the junction and it is not considered that its loss will give rise to a significantly increased risk to pedestrian or highway safety.

Concerns have also been raised that the proposal will set a precedent for similar applications in the area where private, off street parking at a premium, nevertheless applications must be assessed and determined on their own merits.

A response has also been received from the Conservation Officer whom has commented that the existing boundary walls appeared to be in a poor condition and are of a low architectural or historic interest. Consequently, they do not make a significant contribution to the character and appearance of the designated Conservation Area and that their removal may provide an opportunity to enhance the Conservation Area. The proposal is therefore considered to accord with the provisions of policies PS20 and AT1 of the JLDP.

Conclusion

The proposal is considered to be acceptable and it is not considered that the proposal will have a detrimental impact upon pedestrian or highway safety or upon the character and appearance of the designated Conservation Area.

Recommendation

(01) The development shall begin not later than five years from the date of this decision.

Reason: To comply with the requirements of Section 91(1) of the Town and Country Planning Act 1990 (as amended).

(02) The car parking accommodation shall be completed in full accordance with the details as shown on drawing reference OBS-2018-057-PD001 before the use hereby permitted is commenced and thereafter retained solely for those purposes.

Reason: To enable vehicles to draw off, park and turn clear of the highway to minimise danger, obstruction and inconvenience to users of the adjoining highway.

- (03) The development hereby permitted shall be carried out in strict conformity with the details shown on the plans below, contained in the form of application and in any other documents accompanying such application unless included within any provision of the conditions of this planning permission:
 - Proposed Parking Drawing: OBS-2018-057-PD001

Reason: To ensure that the development is implemented in accord with the approved details.

The development plan covering Anglesey is the Anglesey and Gwynedd Joint Local Development Plan (2017). The following policies were relevant to the consideration of this application: PCYFF1, PCYFF2, PS20, AT1

In addition the Head of Service be authorised to add to, remove or amend/vary any condition(s) before the issuing of the planning permission, providing that such changes do not affect the nature or go to the heart of the permission/development.

Planning Committee: 07/10/2020

Application Reference: FPL/2020/45

Applicant: Mr & Mrs Hogan

Description: Full application to increase the number of touring caravans (an extra 23) from 15 to 38 on

the site at

Site Address: Talli Ho, Prys Iorwerth Uchaf, Bethel, Bodorgan



Report of Head of Regulation and Economic Development Service (Gwen Jones)

Recommendation: Permit

Reason for Reporting to Committee

The planning application has been called into the planning committee for consideration by the Chair on the request of the Local Member due to local concern.

Proposal and Site

This is a full planning application to increase the number of touring caravans from 15 to 38 together with the erection of a new toilet block and landscaping works at Talli Ho, Bodorgan.

The application site is located in an open countryside location. It benefits from an extant planning permission for a 15 pitch caravan site approved under planning application 36C279C.

Key Issues

The key issues are:-

- · Policy Considerations
- · Highway Considerations
- Landscape
- Affect on the amenities of adjacent residential properties.

Policies

Joint Local Development Plan

PCYFF2 – Development Criteria

PCYFF3 - Design and Place Shaping

PCYFF4 – Design and Landscaping

PS14 – The Visitor Economy

TWR5 – Touring Caravan, camping and temporary alternative camping accommodation

AMG2 - Special Landscape Area

PS19 - Conserving and where appropriate enhancing the natural environment

AMG5 – Local Biodiversity Conservation

PS4 - Sustainable transport, development and accessibility

TRA4 – Managing Transport Impacts

SPG - Holiday Accommodation (2007)

SPG - Tourism Accommodation and Facilities (not yet adopted)

Planning Policy Wales Chapter 5: Technical Advice Note 13: Tourism

Response to Consultation and Publicity

Consultee	Response
lechyd yr Amgylchedd / Environmental Health	Comments
Cynghorydd Nicola Roberts	Call in to the Planning Committee due to local concern.
Ymgynghorydd Ecolegol ac Amgylcheddol / Ecological and Environmental Advisor	No objection
YGC (Ymgynhoriaeth Gwynedd Consultancy)	No response
Cyfoeth Naturiol Cymru / Natural Resources Wales	Standard Comments
Priffyrdd a Trafnidiaeth / Highways and Transportation	No objection; however, requested a travel plan for the development.
Cyngor Cymuned Llangristiolus Community Council	Objection due to increased traffic on the road. Enough visitors in the area which is putting pressure on resources, health etc especially over the last few months. There is another caravan site 'Y Fronydd' and increasing the numbers would have a negative impact on the area visually and cultural. Cars speed on the B4422 and the increase in caravans turning down the road would increase the risk of accidents.

TUVNANARVAA DAIVAA RANARS	Requested that the application be called into the planning committee due to local concerns.
Cynghorydd Eric Wyn Jones	No response

Neighbouring properties were notified in writing of the development. The expiry date for receiving representations was the 15/07/2020. At the time of writing the report 3 letters of objection had been received.

- Narrow road and not adequate to serve an increase of traffic
- Opening Hours of horse business
- Noise levels
- The property is for sale
- No details of spacing between caravans
- No provisions for signage
- · Surface water not addressed
- Chemical disposal closets not demonstrated
- The proposal will have a negative impact on our business

In response to the objections raised:

- The highways department has confirmed that they are satisfied with the development providing the applicant provides a travel plan.
- The planning application made is for an increase in numbers on the seasonal caravan site.
- It is not considered that noise levels will be increased to such a degree to warrant refusing the planning application.
- It is not a planning consideration that the site is for sale
- Spacings of the caravans are shown on the proposed site plan and there will be a requirement for them to comply with Environmental Health Spacings.
- No signs are proposed with the planning application.
- No hard surfaces are proposed as part of the planning application; therefore, there will be no impact upon surface water.
- Toilet facilities are provided with the planning application and there will be a requirement for the applicant to comply with Environmental Health Standards.
- Consideration cannot be given to competition from other caravan sites nearby as this is not a planning consideration.

Relevant Planning History

36C279 - Conversion of outbuilding at Prys Iorweth Uchaf, Bodorgan- Approved 2/4/08

36C279A - Conversion of outbuilding into two holiday units at Prys Iorweth - Approved16/3/11

36C279B – Alterations and Extensions at Prys Iorweth Uchaf – Approved 23/3/12

36C279C - Full Planning - Cais llawn ar gyfer newid defnydd safle clwb carafanau a gwersylla o 5 llain carafan i 15 llain caravan tymhorol ar dir yn / Full application for the change of use of a 5 pitch caravan and camping club camp site to a 15 pitch seasonal caravan site on lan - Talli-Ho, Prys Iorweth, Cerrigceinwen, Bodorgan – Approved 7/11/16

36C279D/DIS - Discharge of Conditions - Cais i ryddhau amodau (03) (tirlunio) a (04)(cynllun teithio o ganiatâd cynllunio 36C279C yn / Application to discharge conditions (03)(landscaping) and (04) (travel plan) from planning permission 36C279C at - Talli-Ho, Prys Iorweth Uchaf, Bodorgan – Discharged 23/5/17

Main Planning Considerations

The Proposal

The application is to increase 15 seasonal pitches to 38 seasonal pitches from March to October. The location is in a fairly sheltered position on the site, screened to some extent from roads with some longer distance views possible.

Policy

Chapter 5 of Planning Policy Wales recognises that a wide range of activities, facilities and types of development is vital to economic prosperity and job creation and that tourism can be a catalyst for regeneration, improvement of the built environment and environmental protection. It recognises that in rural areas, tourism-related development is an essential element in providing for a healthy and diverse economy.

Technical Advice Note 13: Tourism (1997) is relevant and also TAN 6: Planning for Sustainable Communities (2010) contains advice such as the location of development.

The overarching strategic policy for tourism in the JLDP is Policy PS14: The Visitor Economy. There are a number of considerations that are relevant to the majority of proposals for extensions to tourism facilities and holiday accommodation. These include high quality development in terms of design, layout and appearance. The primary consideration will be the overall quality of the proposal against policies of the JLDP.

Policy PCYFF2 states that development proposals should not have an adverse impact upon the health, safety or amenity of the local community.

Policy PCYFF3 states that proposals will be expected to take into account the natural, historic and built environment context and contributes to the creation of attractive, sustainable places, and,

Policy PCYFF4 which states that proposals should integrate into their surroundings. Proposals that fail to show appropriate to the nature, scale and location of the proposed development how landscaping has been considered from the outset will be refused.

Policy TWR5 provides the primary policy framework for the provision of extension of existing sites and considerations of the policy is the type of units, landscape and highway considerations, periods of operation, ancillary facilities, excessive use of hardstanding and man-made features. The type of units covered by this policy includes touring caravans, motorhomes, campervans, etc. There will be a requirement for an amenity block as many forms of units do not contain facilities such as toilets and showers.

Paragraph 6.1.2 of the SPG states that temporary alternative camping units have less impacts on the landscape than permanent alternative camping accommodation and can be removed when not in use.

Main Considerations

The application site has planning permission for 15 seasonal pitches for touring caravans. The proposal is to increase the number of seasonal pitches from 15 to 38 together with the erection of a new toilet block. The application site is enclosed by existing trees and hedges.

The application site is not being increased as part of this planning application and the land used for the 38 touring caravans matches the area of land granted planning permission under the previous planning application.

	· · · · · · · · · · · · · · · · · · ·
	The application site area is not increased from that originally approved under planning application
36C27	79C.
	It is not considered that the application site is obtrusive and a landscaping scheme has been
submi	tted with the planning application which will further screen the application site from the most
promir	nent locations.
	There will be no physical connection to the ground as there will be no concrete bases, roads or
tracks	as part of the application,
	The new toilet block is not located in an obtrusive location and is screened by existing outbuildings
trees a	and hedges
	It is considered that the development is high quality in terms of design, layout and appearance.

Having considered the proposal, against current policies and guidance it is considered that the planning

application complies with relevant policies for the following reasons:-

Landscape Considerations

Landscape character, natural and built conservation features, setting, the availability of views, site layout and screening are important considerations in assessing tourism proposals. The JLDP policies state that new developments should be located in an unobtrusive location. An unobtrusive location is defined in the plan as one which is well screened by existing landscape features and/or where units can be readily assimilated into the landscape without the need for excessive man made features.

Policy PCYFF4: Design and Landscaping states that all proposals should integrate into their surroundings. Proposals that fail to show how landscaping has been considered from the outset as part of the design proposal will be refused.

The application site is surrounded by mature trees and hedges; however, the applicant has agreed to plant further trees and hedges on the South and South East boundary; this will ensure that the further improvements is made to the landscaping of the site and provides biodiversity enhancement.

Special Landscape Area

The application site is located within a Special Landscape Area. Policy AMG2 of the JLDP states that proposals within SLA's need to ensure that there is no significant adverse detrimental impact on the landscape and development should aim to maintain, enhance or ensure the recognised character and qualities.

It is not considered that the proposal will have a significant adverse detrimental impact upon the SLA and further landscaping proposals will be undertaken as part of the planning application.

Biodiversity.

Section 6, part 1 of the Environmental (Wales) Act 2016 states that a public authority must seek to maintain and enhance biodiversity. The aim of Policy AMG5 is to ensure protection and improvements to local biodiversity. Further landscaping work is proposed to the South and South East boundary of the site, this will play its part in biodiversity enhancement as required under policy AMG5.

Highways

The Highways Authority has confirmed that the road network leading up to the site is good and the proposal will not generate a significant increase of use of the existing road network. The vehicular access has good visibility in both directions and they confirm that they have no objection.

However they have recommended that the applicant provide a Travel Plan to manage vehicles arriving and departing the site to avoid additional conflicts at the access to the public highway as the access is too narrow for two vehicles to pass each other.

No travel plan has been received with the planning application; however, there is a condition requiring the applicant to provide a Travel Plan prior to any further caravans being placed on the land.

Affect on Neighbouring Properties

Policy PCYFF2 of the Joint Local Development plan states that development proposals should not have an adverse impact upon the health, safety or amenity of the local community. The nearest property is known as Plas Iorweth Ganol. The neighbouring property is located approx. 143m away from the application site. As this is an existing caravan site and bearing in mind that the area of the land is not increasing from that previously approved it is not considered that the proposal will have undue impact upon their amenity in this case.

Conclusion

In summary the proposal to increase 15 seasonal caravan pitches to 38 seasonal caravan pitches aligns with material policies and is acceptable having weighted the material considerations described in the report.

Recommendation

(01) The development shall begin not later than five years from the date of this decision.

Reason: To comply with the requirements of Section 91(1) of the Town and Country Planning Act 1990 (as amended).

(02) All planting in the approved details of landscaping (contained in plan reference TH-01 Proposed Landscape Scheme August 2020) shall be carried out in the first planting seasons following the use of the site or the completion of the development, whichever is the sooner; and any trees or plants which within a period of 5 years from the completion of the development die, are removed or become seriously damaged or diseased shall be replaced in the next planting season with others of similar size and species. The planting shall be retained for the life of the development hereby approved.

Reason: In order that the proposal integrates into its surroundings as per requirements of PCYFF 4.

(03) No development shall take place until a travel plan for the development has been submitted to and approved in writing by the local planning authority. The site shall be operated in accordance with the approved document for the lifetime of the development.

Reason: In the interests of highway safety.

(04) The site shall be used for the siting of no more than 38 touring caravans (to include motorhomes) between 1st March and 31st October in any year. No tented camping shall be permitted on the site.

Reason: To define the scope of this permission

- (05) The development hereby permitted shall be carried out in strict conformity with the details shown on the plans below, contained in the form of application and in any other documents accompanying such application unless included within any provision of the conditions of this planning permission.
 - Location Plan
 - Proposed Landscaping Scheme Received 4/9/20

Reason: To ensure that the development is implemented in accord with the approved details.

In addition the Head of Service be authorised to add to, remove or amend/vary any condition(s) before the issuing of the planning permission, providing that such changes do not affect the nature or go to the heart of the permission/development.

Planning Committee: 07/10/2020

Application Reference: HHP/2020/168

Applicant: Mr & Mrs C.C.King

Description: Full application for the demolition of the outbuilding and erection of an annexe at

Site Address: Tyn Lon, Llaneilian



Report of Head of Regulation and Economic Development Service (Joanne Roberts)

Recommendation: Permit

Reason for Reporting to Committee

At the request of the Local Member - Councillor Richard Owain Jones.

Proposal and Site

The application is made for the demolition of an existing dutch barn and erection of detached annexe.

The application site is located in the open countryside along a single track highway which terminates at a farm and is within a designated Area of Outstanding Natural Beauty.

Key Issues

The key issues is whether the proposal complies with relevant local and national planning policies and whether the proposal is acceptable in terms of design and impact upon the character and appearance of the designated area.

Policies

Joint Local Development Plan

Policy PCYFF 2: Development Criteria

Policy PCYFF 3: Design and Place Shaping

Policy AMG 1: Area of Outstanding Natural Beauty Management Plans

Planning Policy Wales (Edition 10, December 2018)

Technical Advice Note 12: Design (2016)

Supplementary Planning Guidance - Design Guide for the Urban and Rural Environment (2008)

Response to Consultation and Publicity

Consultee	Response
Cynghorydd Richard Griffiths	No response at the time of writing the report.
Cynghorydd Aled Morris Jones	No response at the time of writing the report.
Cynghorydd Richard Owain Jones	Request that the application be referred to the Planning and Orders Committee for determination.
Cyngor Cymuned Llaneilian Community Council	There are concerns in relation to the size of the annexe, that there is no family purposes and that it would be independent of the existing dwelling.
Ymgynghorydd Tirwedd / Landscape Advisor	No response at the time of writing the report.
Ymgynghorydd Ecolegol ac Amgylcheddol / Ecological and Environmental Advisor	Comments on the submitted Bat Survey Report and recommending that the precautionary actions be followed.
Priffyrdd a Trafnidiaeth / Highways and Transportation	No response at the time of writing the report.
Ymgynghoriadau Cynllunio YGC	No response at the time of writing the report.
Dwr Cymru Welsh Water	Comments/advice
Cyfoeth Naturiol Cymru / Natural Resources Wales	No objection / advice.

The application has been publicised through the posting of personal notification letters on the occupiers of the neighbouring properties. The latest date for the receipt of representations was the 27/08/2020. At the time of writing this report no representations had been received.

Relevant Planning History

24C227 - Alterations and extesions at Tyn Lon, Llaneilian - Granted 26.10.04

24C227A - Demolition, alterations and extensions to Tyn Lon, Llaneilian - Granted 25.10.10

24C277C - Amended plans for alterations and extensions to Tyn Lon, Llaneilian - Granted 12.07.11

Main Planning Considerations

The application site is located in the open countryside outside any defined development boundary and in a designated Area of Outstanding Natural Beauty.

The proposal involves the demolition of the existing dutch barn and the erection of a detached selfcontained annexe.

There is no specific development plan policy relating to annexes and the application therefore falls to be considered under generic policies relating to design etc.

The proposed new annexe, whilst detached from the main dwelling is located in close proximity to the main dwelling and will share the same access parking and garden area. The scale of the annexe is considered to be acceptable and is subservient to the existing dwelling, it is also considered to be acceptable in terms of its design which is in keeping with the character and appearance of the existing dwelling on accordance with policy PCYFF3 of the Joint Local Development Plan. Any permission granted will be subject to a condition that it is only used as an annexe incidental to the existing dwelling.

It is not considered that the proposal will give rise to detrimental effects on natural beauty, AONB features or special qualities and therefore accords with policy AMG 1 of the Joint Local Development Plan.

The existing building to be demolished has been subject to a Bat Survey Report which accompanies the application. Although no evidence of bats were found, the report make a number of recommendations and these will be conditioned to be followed in any approval.

Conclusion

The proposal is considered to be acceptable subject to conditions.

Recommendation

(01) The development shall begin not later than five years from the date of this decision.

Reason: To comply with the requirements of Section 91(1) of the Town and Country Planning Act 1990 (as amended).

(02) The annexe hereby permitted shall not be occupied at any time other than for purposes ancillary to the residential use of the dwelling. At no time shall it be otherwise occupied, let, leased, sold or disposed of.

Reason: To define the scope of this permission.

(03) The development hereby approved shall be carried out in accordance with the Mitigation and Recommendations detailed in section 7.0 of the Bat Survey Report by Ecological Assessment by Enfys Ecology dated 12/12/2019.

Reason: To safeguard any protected species which may be present.

- (04) The development hereby permitted shall be carried out in strict conformity with the details shown on the plans below, contained in the form of application and in any other documents accompanying such application unless included within any provision of the conditions of this planning permission:
 - Location Plan
 - Proposed Plans: 03:16:19
 - Bat Survey Report, Enfys Ecology dated 12.12.2019

Reason: To ensure that the development is implemented in accord with the approved details.

The development plan covering Anglesey is the Anglesey and Gwynedd Joint Local Development Plan (2017). The following policies were relevant to the consideration of this application: PCYFF2, PCYFF2, AMG1.

In addition the Head of Service be authorised to add to, remove or amend/vary any condition(s) before the issuing of the planning permission, providing that such changes do not affect the nature or go to the heart of the permission/development.

Planning Committee: 07/10/2020

Application Reference: MAO/2020/16

Applicant: Grwp Llandrillio-Menai

Description: Minor amendments to scheme previously approved under planning permission

34C304K/1/EIA/ECON so as to allow development to commence on plot 2 on land at

Site Address: Coleg Menai, Llangefni



Report of Head of Regulation and Economic Development Service (Iwan Jones)

Recommendation: Permit

Reason for Reporting to Committee

Application 34C304K/1/EIA/ECON was subject to an Environmental Impact Assessment and determined by the Planning and Orders Committee

Proposal and Site

The application is submitted under section 96A which seeks non material amendments to some conditions in relation to the outline consent in order to allow certain plots to progress at separate times to other plots.

The outline permission was granted under planning permission 34C304K/1/EIA/ECON was a hybrid planning application. The outline aspect of the permission included 153 dwellings, a hotel and food and

beverage facility along with associated parking and works. That part of the site which was granted outline permission was identified as 'Site B' and included five separate plots as part of the masterplan.

Key Issues

Whether or not the proposed amendments to the conditions can be considered as a no material minor amendment.

Policies

Joint Local Development Plan

Strategic Policy PS 6: Alleviating and Adapting to the Effects of Climate Change

Strategic Policy PS 5: Sustainable Development

Strategic Policy PS 4: Sustainable Transport, Development and Accessibility

Strategic Policy PS 2: Infrastructure and Developer Contributions

Strategic Policy PS 1: Welsh Language and Culture

Policy ISA 1: Infrastructure Provision

Policy ISA 5: Provision of Open Spaces in New Housing Developments

Policy TRA 2: Parking Standards

Policy TRA 4: Managing Transport Impacts

Policy PCYFF 2: Development Criteria

Policy PCYFF 4: Design and Landscaping

Policy PCYFF 3: Design and Place Shaping

Policy PCYFF 1: Development Boundaries Policy PCYFF 6: Water Conservation

Policy PCYFF 5: Carbon Management

Policy TAI 1: Housing in Sub-Regional Centre & Urban Service Centres

Policy TAI 8: Appropriate Housing Mix

Policy TAI 15: Affordable Housing Threshold & Distribution

Response to Consultation and Publicity

Consultee	Response
Dwr Cymru Welsh Water	No Objection
Gwasanaeth Cynllunio Archeolegol Gwynedd Archaeological Planning Service	No Comments
Strategol Tai / Housing Strategy	No Objection
Ymgynghorydd Ecolegol ac Amgylcheddol / Ecological and Environmental Advisor	No Objection
Ymgynghorydd Tirwedd / Landscape Advisor	No Objection
lechyd yr Amgylchedd / Environmental Health	No Repsonse
Llywodraeth Cymru (Priffyrdd/Highways)	No Response

Relevant Planning History

34C304 - Erection of a new agricultural building at – Granted 08/04/93

34C304A - Change of use of land from agricultural to a playing field and car park at - Granted 06/05/94

34C304B - Erection of a manure and slurry store on land at - Granted 15/09/94

- 34C304C Extensions to create a boiler room at Granted 20/01/95
- 34C304D Erection of an extension on to the existing workshop at Granted 06/06/96
- 34C304E Erection of new farm buildings along with alterations to the existing buildings at Granted 06/03/97
- 34C304F Construction of a new teaching building along with alterations and improvements to the access road serving the site at Granted 05/12/96
- 34C304G Re location of the 3 greenhouses along with the erection of a new potting shed / store at Granted 03/02/96
- 34C304H Retention of the 6 mobile classrooms on land at Granted 06/06/97
- 34C304J Erection of a food technology unit together with associated car parking on land at Granted 23/03/01
- 34C304K Erection of new farm buildings together with the re-siting of an existing farm building on land at Granted 13/07/99
- 34C304L Erection of an extension on the existing brickwork workshop at Granted 04/08/99
- 34C304M Removal of existing temporary building and the erection of 2 temporary classrooms at Granted 14/06/00
- 34C304N Extension to the food technology unit at Granted 23/03/01
- 34C304P Demolition of the existing buildings and erection of a two storey teaching unit with associated car parking facilities at Granted 24/04/02
- 34C304R -Alterations and Extensions to engineering workshop at Granted 06/11/02
- 34C304T Extension to the existing engineering workshop at Granted 08/10/03
- 34C304W Erection of an aluminium glazed extension to form lobby at Granted 09/02/07
- 34C304X Extension to car park at Granted 01/08/08
- 34C304Y Construction of a new Education Facility building to provide specialist energy and Fabrication Skills together with the removal of existing temporary tent structure Granted 23/02/09
- 34C304Z Demolition of three existing buildings, erection of a two storey extension to the Energy and Fabrication Centre together with an extension to the car park Granted 16/06/10
- 34C304A/1 Erection of a temporary modular building to provide training facility Granted 14/09/11
- 34C304B/1 Erection of a two storey extension to the food technology centre Granted 11/04/12
- 34C304C/1/SCR Screening opinion for the provision of heavy plant track ways, construction of hard standing areas, the erection of a security fence around the vehicle storage and the construction of a designated area for fire training equipment EIA Not Required 07/12/12

34C304D/1 Full application for the provision of heavy plant track ways, construction of hard standing areas, the erection of a security fence around the vehicle storage and the construction of a designated area for fire training equipment – Granted 14/12/13

34C304E/1/RE - Full application for the erection of one 5.5kw wind turbine with a maximum mast height of up to 9m, rotor diameter of up to 3.1m, swept area of up to 16 metre square and a maximum upright vertical tip height of up to 15.24m – Approved 30/03/2016

34C304F/1/ECON - Extension to the existing campus comprising of the erection of three; three-storey units with 250 no associated car parking, a separate unit comprising of a gym and fitness studio with 60 no associated car parking together with an all-weather outside football pitch, and sustainable drainage system with all matters reserved- Approved 27/10/15

34C304G/1/SCR - Screening opinion for the an extension to the existing campus comprising of the erection of three; three-storey units with 250 no associated car parking, a separate unit comprising of a gym and fitness studio with 60 no associated car parking together with an all-weather outside football pitch, and sustainable drainage system with all matters reserved – 26/10/15 EIA Not Required

34C304H/1 - Application for a prior notification of proposed demolition at Coleg Menai, Llangefni – Permitted Development 16/10/2015

34C304J/1 - Full application for the construction of an educational facility to block 3 at coleg Menai, Llangefni Permitted 24/02/2016

34C304K/1/EIA/ECON - Hybrid application applying for full planning permission for the creation of a new engineering centre, car parking, children's play area and associated works and applying for outline planning permission with some matters reserved for a residential development of 153 dwellings, a hotel and food and beverage facility along with associated car parking and works on land at Coleg Menai, Llangefni Permitted 25/07/2017

34C304L/1 - Full application for alterations and extensions together with the erection of an external storage at Coleg Menai, Llangefni Permitted 13/06/2017

34C304M/1 - Full application to retain the training modular building and compound for a further 5 years and change of use from Class B1 (offices) to an Alternative Emergency Control Centre (AECC) as a Sui Generis use at Coleg Menai, Llangefni Permitted 27/10/2017

34C304N/1/DIS - Application to discharge condition (07) (Landscaping) of planning permission 34C304K/1/EIA/ECON on land at Coleg Menai, Llangefni Condition Discharged 26/01/2018

34C304P/1/DIS - Application to discharge condition (05) (Construction Environmental Management Plan) of planning permission 34C304K/1/EIA/ECON on land at Coleg Menai, Llangefni Condition Discharged 24/09/2018

34C304Q/1/DIS - Application to discharge condition (15)(a) (Programme of Archaeological work) of planning permission 34C304K/1/EIA/ECON on land at Coleg Menai, Llangefni Condition Discharged 26/01/2018

34C304R/1/DIS - Application to discharge conditions (02)(Planting Strategy) and (03)(Biosecurity Risk Assessment) of planning permission 34C304K/1/EIA/ECON on land at Coleg Menai, Llangefni Condition Discharged 29/03/2018

34C304T/1/DIS - Application to discharge condition (13) (Surface Water) of planning permission 34C304K/1/EIA/ECON on land at Coleg Menai, Llangefni Condition Discharged 26/01/2018

34C304U/1/DIS - Application to discharge condition (08) (Lighting) of planning permission 34C304K/1/EIA/ECON on land at Coleg Menai, Llangefni Condition Discharged 26/01/2018

34C304V/1/DIS - Application to discharge condition (10)(Drainage Scheme) of planning permission 34C304K/1/EIA/ECON on land at Coleg Menai, Llangefni Condition Discharged 26/01/2018

34C304W/1/DIS - Application to discharge condition (09)(Fencing, walling and other enclosure details) of planning permission 34C304K/1/EIA/ECON on land at Coleg Menai, Llangefni Condition Discharged 26/01/2018

34C304X/1 - Full application for alterations and extensions to include food laboratory accommodation and storage building at Coleg Menai, Llangefni. Permitted 26/03/2018.

34C304Y/1 - Full application for the temporary siting of one portacabin and retention of one portacabin at Coleg Menai, Llangefni – Permitted 22/05/2018

34C304Z/1/ECON - Full application for the erection of six buildings, the change of use of field into a heavy plant training area together with the creation of a new car park at Coleg Menai, Ffordd y Coleg, Llangefni – Permitted 25/07/2018

34C304A/2 - Full application for the erection of a workshop at Coleg Menai, Llangefni – Returned to Applicant 07/10/2019

34C304B/2/SCR - Screening opinion for the erection of six buildings, the change of use of field into a heavy plant training area together with the creation of a new car park at Coleg Menai, Ffordd y Coleg, Llangefni EIA not Required 09/07/2018

SCR/2020/39 - Screening opinion for the erection of a further education sports hall, creation of coach parking within existing car park and associated landscaping on land at Coleg Menai, Ffordd y Coleg, Llangefni EIA not Required 11/08/2020

RM/2020/10 - Application for reserved matters for the erection of 60 dwellings together with associated development on land at Coleg Menai, Llangefni Not yet determined

RM/2020/11 – Application for reserved matters for the erection of 91 dwellings together with associated development on land at Coleg Menai, Llangefni Not yet determined

FPL/2020/162 - Full application for the erection of a further education sports hall, creation of coach parking within existing car park and associated landscaping on land at Coleg Menai, Llangefni Not yet determined

Main Planning Considerations

A Hybrid application for full planning permission for the creation of a new engineering centre, car parking, children's play area and associated works and applying for outline planning permission with some matters reserved for a residential development of 153 dwellings, a hotel and food and beverage facility along with associated car parking and works on land at Coleg Menai, Ffordd y Coleg, Llangefni was approved under planning permission reference 34C304K/1/EIA/ECON on the 25/07/2017.

The application as accompanied by an Environmental Statement which informs the proposals including landscape and visual impact, ecology and Nature Conservation, Cultural Heritage and Archaeology.

The part of the site which relates to the outline permission was identified within the masterplan as 'Site B' which was separated into five plots as summarised below:

- Plot 1 Residential Housing, parking and play area
- Plots 2 Affordable Housing

- Plot 3 Affordable Housing
- Plot 4 Residential Housing
- Plot 5 Hotel and food and beverage facility

Conditions 1-17 of planning permission 34C304K/1/EIA/ECON relates to the full planning permission whilst conditions 18 -44 relates to the outline consent.

The new engineering centre of the full planning permission has been completed, whilst matters relating to the outline consent remain outstanding. However, two separate reserved matters have been submitted and currently being considered which relates to the residential aspect of the outline consent.

The wording of the conditions attached to permission 34C304K/1/EIA/ECON links all the plots within Site B, restricting the ability of certain plots to progress in advance of / or at different time to other plots. Since the granting of the permission, plots are now co-owned and therefore developers want to commence works at various times. The current section 96A application therefore seeks non material amendments to some conditions in relation to the outline consent in order to allow certain plots to progress at separate times to other plots.

The Welsh Government have published "Planning Guidance: Approving Non-material amendments to an Existing Planning Permission" which is helpful in setting out the "starting point" in determining what may be deemed as being "non-material". It states:

"2.6 In deciding whether or not a proposed change is non-material, consideration should be given to the effect of the change, together with any previous changes made to the original planning permission. When assessing and determining whether or not a proposed change would qualify as non-material amendment, local planning authorities may wish to consider the following tests:

- (a)(i) is the scale of the proposed change great enough to cause an impact different to that caused by the original approved scheme; and
- (a) (ii) would the proposed change result in a detrimental impact either visually or in terms or local amenity?
- (b) would the interests of any third party or body be disadvantaged in planning terms; or
- (c) would the proposed change conflict with national or development plan policies?
- 2.7 The tests are considered a 'starting point' for local planning authorities in their consideration of non-material amendments. There may be other considerations that will identify if a proposed amendments is non-material depending on the circumstances of each case.

As previously stated, the application seeks to amendments to some condition in order to allow certain plots to progress at separate times. Each condition being varied are outlined below together with what is being proposed:

Condition 18:

The approval of the Council shall be obtained before any development is commenced to the following reserved matters viz. the layout, scale, appearance of the buildings and the landscaping of the site subject to this outline planning permission. ("Site B")

Reason: To comply with the requirements of the Town and Country Planning Act 1990.

Proposed change in order to include reference to each plot within "Site B":

The approval of the Council shall be obtained before any development is commenced to the following reserved matters viz. the layout, scale, appearance of the buildings and the landscaping. Reserved matters shall be submitted on plots 1-5 of the site subject to this outline planning permission. ("Site B")

Condition 21:

Prior to the commencement of work on the car park a strategy ("the Planting Strategy") for "Site B" shall be submitted to and approved in writing by the Local Planning Authority to demonstrate that planting connectivity ("Planting connectivity" means; A line, or lines, of continuous/ near continuous planting which allow and facilitate the free movement of wildlife species (such as red squirrel) along the corridor, normally between (or close to) areas of favourable habitat, and also facilitate spread of woodland ground flora over longer timeframes, thereby enabling greater overall ecological sustainability and viability in a given area.) will be adequately maintained. The Planting Strategy shall include; the corridor to be retained/established, the planting required with species composition to be undertaken and lighting specifications to be utilized along this corridor and adjacent areas where light spill may affect the corridor, and a management and maintenance plan ensuring that the Planting Strategy is thereafter implemented in full in accordance with the approved details throughout the lifetime of the development.

Reason: To protect any protected species.

Proposed change in order to include reference to each plot within "Site B":

Prior to the commencement of work on the car park a strategy ("the Planting Strategy") for plots 1-5 within "Site B" shall be submitted to and approved in writing by the Local Planning Authority to demonstrate that planting connectivity ("Planting connectivity" means; A line, or lines, of continuous/ near continuous planting which allow and facilitate the free movement of wildlife species (such as red squirrel) along the corridor, normally between (or close to) areas of favourable habitat, and also facilitate spread of woodland ground flora over longer timeframes, thereby enabling greater overall ecological sustainability and viability in a given area.) will be adequately maintained. The Planting Strategy shall include; the corridor to be retained/established, the planting required with species composition to be undertaken and lighting specifications to be utilized along this corridor and adjacent areas where light spill may affect the corridor, and a management and maintenance plan ensuring that the Planting Strategy is thereafter implemented in full on each plot in accordance with the approved details throughout the lifetime of the development.

Condition 22:

Prior to the commencement of work on the Car Park a Biosecurity Risk Assessment ("the Assessment") shall be submitted to and approved in writing by the Local Planning Authority. The Assessment as approved shall be implemented during the course of the development in accordance with a timetable within the Assessment and shall include a management and maintenance plan ensuring that the Assessment as approved is thereafter implemented in full throughout the lifetime of the development.

Reason: To protect the wildlife present.

Proposed change in order to include reference to each plot within "Site B":

Prior to the commencement of work within plots 1-5 of "Site B" a Biosecurity Risk Assessment ("the Assessment") for each plots shall be submitted to and approved in writing by the Local Planning Authority. The Assessment as approved shall be implemented during the course of the development in accordance with a timetable within the Assessment and shall include a management and maintenance plan ensuring that the Assessment as approved is thereafter implemented in full throughout the lifetime of the development.

Condition 23:

Prior to the commencement of any works a Construction Environmental Management Plan (including a Construction Travel Plan) ("the Plan") shall be submitted to and approved in writing by the Local Planning Authority. The Plan shall include the following matters and the times and duration for when such steps shall be operative:

- Protective measures to trees and shrubs

- Signage for the construction traffic, pedestrians and other users of the site,
- Controls on the arrival and departure times for the construction vehicles;
- Piling methods (if employed)
- Earthworks:
- Hoardings to the site,
- Hours of working,
- Details of how noise, lighting, dust and other airborne pollutants, vibration, smoke, and odour from construction work will be controlled and mitigated
- Waste management and disposal and material re use,
- Prevention of mud / debris being deposited on public highway;
- Protection of the amenities of nearby residential occupiers
- Materials storage; and hazardous material storage and removal.
- Emergency Containment Procedures
- -The routing to and from the site of construction vehicles, plant and deliveries
- The parking of vehicles for site operatives and visitors
- Loading and unloading of plant and materials
- Storage of plant and materials
- Wheel washing facilities where appropriate
- A system for the management of complaints from local residents

The developer shall ensure that the requirements of the approved plan shall be adhered to throughout the construction of the development.

Reason: To ensure the construction environment is not harmful to the amenities or wildlife of the locality.

Proposed change in order to include reference to each plot within "Site B":

Prior to the commencement of any works within Plots 1-5 of "Site B" a Construction Environmental Management Plan (including a Construction Travel Plan) ("the Plan") on each plot shall be submitted to and approved in writing by the Local Planning Authority. The Plans shall include the following matters and the times and duration for when such steps shall be operative:

- Protective measures to trees and shrubs
- Signage for the construction traffic, pedestrians and other users of the site,
- Controls on the arrival and departure times for the construction vehicles;
- Piling methods (if employed)
- Earthworks;
- Hoardings to the site,
- Hours of working,
- Details of how noise, lighting, dust and other airborne pollutants, vibration, smoke, and odour from construction work will be controlled and mitigated
- Waste management and disposal and material re use,
- Prevention of mud / debris being deposited on public highway;
- Protection of the amenities of nearby residential occupiers
- Materials storage; and hazardous material storage and removal.
- Emergency Containment Procedures
- -The routing to and from the site of construction vehicles, plant and deliveries
- The parking of vehicles for site operatives and visitors
- Loading and unloading of plant and materials
- Storage of plant and materials
- Wheel washing facilities where appropriate
- A system for the management of complaints from local residents

The developer shall ensure that the requirements of the approved plan shall be adhered to throughout the construction of the development.

Condition 28:

With the exception of those identified in the Tree Retention & Removal Plan (drawing number CS087795-CAP-XX-00-DR-L-0011 Rev P3 dated 13.12.2016) the prior agreement of the local planning authority in

writing shall be obtained before any trees or hedges on "Site B" subject to this full planning permission or on the boundaries of the site are lopped, topped or felled, and if any such trees or hedges are felled they shall be replaced in accordance with a scheme to be submitted to and agreed in writing with the Local Planning Authority at the same time as obtaining the prior agreement.

Reason: the interests of amenity.

Proposed change in order to include reference to each plot within "Site B":

With the exception of those identified in the Tree Retention & Removal Plan (drawing number CS087795-CAP-XX-00-DR-L-0011 Rev P3 dated 13.12.2016) the prior agreement of the local planning authority in writing shall be obtained before any trees or hedges on plots 1-5 within "Site B" subject to this full planning permission or on the boundaries of the site are lopped, topped or felled, and if any such trees or hedges are felled they shall be replaced in accordance with a scheme to be submitted to and agreed in writing with the Local Planning Authority at the same time as obtaining the prior agreement.

Reason: the interests of amenity.

Condition 29:

The site ("Site B") shall be landscaped and trees and shrubs shall be planted in accordance with a scheme to be agreed in writing with the local planning authority before any development work is commenced on the site. This planting and landscaping work shall be carried out in full to the satisfaction of the local planning authority during the first planting season following the occupation of the building(s) or the completion of the development, whichever is the sooner. The said trees and shrubs shall be maintained throughout the lifetime of the development and any trees or shrubs that die, or become severely damaged or seriously diseased during this period shall be replaced in the next planting season with others of similar size and species to those originally required to be planted, unless the local planning authority gives written consent to any variation.

Reason: In the interests of amenity.

Proposed change in order to include reference to each plot within "Site B" and details to be approved before any works is commenced on each plot rather than the whole site:

Plots 1-5 within "Site B" shall be landscaped and trees and shrubs shall be planted in accordance with a scheme to be agreed in writing with the local planning authority on each plot before any development work is commenced on each plots. This planting and landscaping work shall be carried out in full to the satisfaction of the local planning authority during the first planting season on each plot following the occupation of the building(s) or the completion of the development, whichever is the sooner. The said trees and shrubs shall be maintained throughout the lifetime of the development and any trees or shrubs that die, or become severely damaged or seriously diseased during this period shall be replaced in the next planting season with others of similar size and species to those originally required to be planted, unless the local planning authority gives written consent to any variation.

Condition 33:

The commencement of the Development shall not take place until a Travel Plan has been submitted to, approved in writing by and deposited with the Council. The Plan shall set out proposals to positively encourage visitors, staff and contractors to travel to and from the Site by alternative means of travel to single occupancy private car, set out a timetable for implementation and a programme and methodology for monitoring and review. The approved Plan shall be implemented in accordance with the approved timetable.

Reason: To encourage travel to and from the Site by more sustainable means than single occupancy cars.

Proposed change in order to include reference to each plot within "Site B" and details to be approved before any works is commenced on each plot rather than the whole site:

The commencement on plots 1-5 within "Site B" of the Development shall not take place until a Travel Plan has been submitted to, approved in writing on each plot by and deposited with the Council. The Plan shall set out proposals to positively encourage visitors, staff and contractors to travel to and from the Site by alternative means of travel to single occupancy private car, set out a timetable for implementation and a programme and methodology for monitoring and review. The approved Plan shall be implemented on each site in accordance with the approved timetable.

Condition 35:

No development shall commence until measures are in place to secure the future maintenance of the roads and drainage in accordance with details to be submitted to and approved in writing by the local planning authority.

Reason: To comply with the requirements of the Highway Authority, in the interests of safety and amenity to ensure there is safe and convenient access to the various parts of the development site

Proposed change in order to include reference to each plot within "Site B" and details to be approved before any works is commenced on each plot rather than the whole site:

No development shall commence until measures are in place to secure the future maintenance of the roads and drainage in accordance with details to be submitted to and approved in writing by the local planning authority on plots 1-5 within "Site B".

Condition 36:

No development shall commence until a drainage scheme for Site 1 of the development, as identified on Drawing No. CS087795-CAP-XX-00-DR-L-0001 Rev P1 – Site Location Plan, has been submitted to and agreed in writing by the Local Planning Authority. The scheme shall demonstrate that foul flows only from no more than 23 dwellings shall discharge to the public sewer in Lon Talwrn between manhole reference number SH46767151 and SH46767152, as indicated on the extract of the Sewerage Network Plan attached to this decision notice.

Reason: To prevent hydraulic overloading of the public sewerage system, to protect the health and safety of existing residents and ensure no pollution of or detriment to the environment.

Proposed change in order that development is not commenced on site 1 until details are submitted.

Development on site 1 shall not commence until a drainage scheme for Site 1 of the development, as identified on Drawing No. CS087795-CAP-XX-00-DR-L-0001 Rev P1 – Site Location Plan, has been submitted to and agreed in writing by the Local Planning Authority. The scheme shall demonstrate that foul flows only from no more than 23 dwellings shall discharge to the public sewer in Lon Talwrn between manhole reference number SH46767151 and SH46767152, as indicated on the extract of the Sewerage Network Plan attached to this decision notice.

Condition 38:

The agreed drainage scheme for each site shall be delivered in full and remain in operation for the duration of the use of any part of the development prior to the occupation of any building hereby approved.

Reason: To prevent hydraulic overloading of the public sewerage system, to protect the health and safety of existing residents and ensure no pollution of or detriment to the environment.

Proposed change in order that to allow each site to operate on their own merits with their own drainage schemes being implemented separately.

The agreed drainage scheme for each site shall be delivered in full and remain in operation for the duration of the use of each site prior to the occupation of any building hereby approved.

Condition 39:

The proposed development site is crossed by a 400mm public rising main and a 150mm public combined sewer with their approximate position being marked on the attached Statutory Public Sewer Record. Their position shall be accurately located and marked out on site before works commence and no operational development shall be carried out within 3 metres either side of the centreline of the 150mm public combined sewer and 4 metres either side of the centreline of the 400mm public rising main.

Reason: To protect the integrity of the public sewers and avoid damage thereto, to protect the health and safety of existing residents and ensure no pollution of or detriment to the environment.

Proposed chance only to induce plot 4 in which the public main is crossing the application site:

The proposed development site is crossed by a 400mm public rising main and a 150mm public combined sewer with their approximate position being marked on the attached Statutory Public Sewer Record. Their position shall be accurately located and marked out on Plot 4 of "Site B" before works commence and no operational development shall be carried out within 3 metres either side of the centreline of the 150mm public combined sewer and 4 metres either side of the centreline of the 400mm public rising main.

Condition 40:

The proposed development site is crossed by trunk/distribution watermains with their approximate position being marked on the attached plan. Their position shall be accurately located and marked out on site before works commence and no operational development shall be carried out within 3 metres either side of the centreline of the public watermains.

Reason: To protect the integrity of the public sewers and avoid damage thereto, to protect the health and safety of existing residents and ensure no pollution of or detriment to the environment.

Proposed chance only to induce plot 4 in which the trunk / distribution watermains is crossing the application site:

Plot 4 of "Site B" is crossed by trunk/distribution watermains with their approximate position being marked on the attached plan. Their position shall be accurately located and marked out on site before works commence and no operational development shall be carried out within 3 metres either side of the centreline of the public watermains.

Condition 41:

No surface water from within the curtilage of the development site ("Site B") shall discharge onto the county highway. No development shall commence until full design details for the drainage of the site have been submitted to and approved in writing by the Local Planning Authority. No building, car park or access road hereby approved shall be brought into use until the approved scheme has been implemented in full in accordance with the approved details.

Reason: To ensure the site is adequately drained without detriment to the adjoining highway.

Proposed change to include reference to each plot and details approved to each plot rather than the whole site. Approved scheme for each plot to be implemented in full prior to the use of individual plot rather than whole site:

No surface water from within the curtilage of Plots 1-5 within "Site B" shall discharge onto the county highway. No development shall commence on each plot until full design details for the drainage of the site have been submitted to and approved in writing by the Local Planning Authority. No building, car park or access road hereby approved shall be brought into use on each plot until the approved scheme has been implemented in full in accordance with the approved details.

Condition 42:

- a) No development (including topsoil strip or other groundworks) shall take place until a specification for a programme of archaeological work has been submitted to and approved in writing by the Local Planning Authority. The development shall be carried out and all archaeological work completed in strict accordance with the approved details.
- b) A detailed report on the archaeological work, as required by condition (a), shall be submitted to and approved in writing by the Local Planning Authority within twelve months of the completion of the archaeological fieldwork or completion of the development, whichever is the sooner.

Reasons:

- 1) To ensure the implementation of an appropriate programme of archaeological mitigation in accordance with the requirements of Planning Policy Wales 2016 and Welsh Office Circular 60/96 Planning and the Historic Environment: Archaeology.
- 2) To ensure that the work will comply with Management of Archaeological Projects (MAP2) and the Standards and Guidance of the Chartered Institute for Archaeologists (ClfA).

Proposed change to include reference to each plot with exception of plots 2 and 3 which required no further works. Gwynedd Archaeological Planning Service have raised no objection.

- a) No development of plots 2 and 3 (including topsoil strip or other groundworks) shall take place until a specification for a programme of archaeological work for plots 2 and 3has been submitted to and approved in writing by the Local Planning Authority. The development at plots 2 and 3 shall be carried out and all archaeological work completed in strict accordance with the approved details.
- b) A detailed report on the archaeological work, as required by condition (a), shall be submitted to and approved in writing by the Local Planning Authority within twelve months of the completion of the archaeological fieldwork or completion of the development at plots 2 and 3, whichever is the sooner.

It is not anticipated that the proposed amendments will be great enough to cause and impact different to that cause by the original approved scheme. It is not considered that the impact would result in a detrimental impact either visually or in term or local amenity.

Consultations relating to the conditions being amended have been undertaken as part of the application. Welsh Water, Gwynedd Archaeological Planning Service, Natural Resources for Wales, and the Authority's Ecologist have raised no objection. It is not considered that third party or body would be disadvantage in planning terms or conflict with national or development plan policies.

Having considered the above and all other material considerations my recommendation is that the proposed amendments are deemed to be non-material and therefore be approved under Section 96A of the Town and Country Planning Act 1990. This decision should

Conclusion

It is considered that the proposed amendments are considered to be non-material amendments.

Recommendation

To grant permission based on the recommended conditions detailed in the report above.

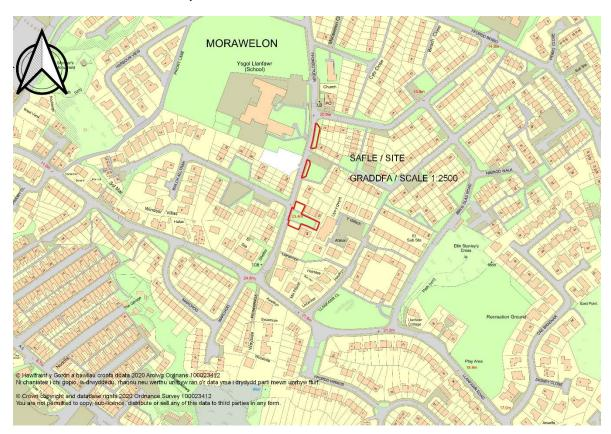
In addition the Head of Service be authorised to add to, remove or amend/vary any condition(s) before the issuing of the planning permission, providing that such changes do not affect the nature or go to the heart of the permission/development.

Application Reference: FPL/2020/105

Applicant: Housing Development Manager

Description: Full application for the construction of additional parking bays at

Site Address: Ffordd Tudur, Holyhead



Report of Head of Regulation and Economic Development Service (Gwen Jones)

Recommendation: Permit

Reason for Reporting to Committee

The planning application is presented to the planning committee as the planning application has been submitted by the Housing Department and on Council owned land.

Proposal and Site

The proposal involves creating a total of 21 new parking spaces at Ffordd Tudur, Holyhead.

Key Issues

- Policy Considerations
- Highway Considerations

• Impact upon adjacent residential properties

Policies

Joint Local Development Plan

Policy PCYFF 2: Development Criteria

Policy ISA 4: Safeguarding Existing Open Space

Policy TRA 2: Parking Standards

Response to Consultation and Publicity

Consultee	Response
Cynghorydd Glyn Haynes	No objection
Cynghorydd Robert Llewelyn Jones	No response
Cyngor Tref Caergybi / Holyhead Town Council	No objection
Priffyrdd a Trafnidiaeth / Highways and Transportation	No objection
Ymgynghoriadau Cynllunio YGC	Standard SuDS advice

Neighbouring properties were notified in writing of the development. The expiry date to receive representations expire on the 8th October. At the time of writing the report no representations had been received.

Relevant Planning History

None

Main Planning Considerations

Policy Considerations

Policy ISA4 'Safeguarding Existing Open Space' states that proposals that will lead to the loss of existing open space including any associated facilities which has significant recreational, amenity or wildlife value will be refused unless they conform with the criteria of the policy.

An assessment has been made on the 3no parcels of land in question has any significant recreational, amenity or wildlife value. It is not considered that the proposal has any wildlife value. Neither the The Town Council nor the Local Members have any objections to the application which may reflect that the sites have little amenity or recreational value. No objections have been received from nearby households adjacent to the site which also reflects that there is no significant amenity value for those households. An assessment has been made on existing open space provisions in the locality (600m from the application site) and there is cearly a surplus of informal play provision within the locality.

Policy PCYFF2: Development Criteria states that planning permission will be refused where the proposed development would have unacceptable adverse impact on the health, safety or amenity of local residents, other land and property uses or characteristics of the locality due to increased activity, disturbance, vibration, noise, dust, fumes, litter, drainage, light pollution, or other forms of pollution or nuisance.

Consideration has been given to the impact of the car parking facilities located in close proximity of nearby residential properties. A fence will be erected on the boundary of the car parking spaces near 61-65 Ffordd Tudur to mitigate any light spill from the cars parking close by.

Policy TRA2: Parking Standards states that parking provision for all modes of transport should be in accordance with the Council's Parking Standards. In line with Planning Policy Wales and Technical Advice Note 18: Transport, the demand for parking spaces for cars should be managed and the parking provision for other modes of transport, such as cycling, should be encouraged.

Parking is very problematic in the area, the locals have requested further parking be made available. It is considered that providing additional car parking spaces will improve the highway network and reduce the number of cars parked on the roadside.

Highway Considerations

Parking is very problematic in the area, the locals have requested further parking be made available. It is considered that providing additional car parking spaces will improve the highway network and reduce the number of cars parked on the roadside. It is considered that the proposal is acceptable and the Highway Authority has confirmed that they are satisfied with the development.

Impact upon adjacent residential properties

Consideration has been given to the impact of the proposal upon the amenity of adjacent residential properties. A balanced judgement has been made on the effect of the car parking spaces upon neighbouring properties and the demanding need for additional parking spaces in the area.

The applicant has agreed to erect a 900mm high wall on the boundary near 61-65 Ffordd Tudur to mitigate possible light pollution from car headlights. There may be some general disturbance from opening and closing car doors; however, the need for additional car parking spaces is much greater than the effects upon adjacent residential properties. The car parking area will serve existing residents and will be an improvement to the congested highway. No objection letters have been received from neighbouring properties.

Conclusion

There is a demanding need for additional parking spaces in this area and it is not considered that the 3no parcels of land in question has any significant recreational, amenity or wildlife value. The proposal will not have a negative impact upon the amenities of adjacent residential properties enough to warrant refusing the planning application. A 900mm high wall has been proposed to the boundary of the site to mitigate any light spill from car headlights shining into windows of existing houses. It is therefore considered that the proposal complies with all relevant policies referred to in the main body of the report.

Recommendation

(01) The development shall begin not later than five years from the date of this decision.

Reason: To comply with the requirements of Section 91(1) of the Town and Country Planning Act 1990 (as amended).

(03) The boundary wall as shown on drawing number 0007 S1 Revision 01 shall be erected prior to the commencement of use of the car park hereby approved.

Reason: In the interest of residential amenity.

(02) The development hereby permitted shall be carried out in strict conformity with the details shown on the plans below, contained in the form of application and in any other documents accompanying such application unless included within any provision of the conditions of this planning permission.

- Proposed Mitigation 0007 S1 Revision 01 received 15/9/20
- Location Plan 0001 S0 P01.1
- Overall Site Plan 0004 S1 Revision 01
- Site Locations Plan 0005 S1 Revision 01
- Highway Detail 0006 S1 Revision 01
- Proposed Parking Layout Option 1 0001 S0 P01.1

Reason: To ensure that the development is implemented in accord with the approved details.

In addition the Head of Service be authorised to add to, remove or amend/vary any condition(s) before the issuing of the planning permission, providing that such changes do not affect the nature or go to the heart of the permission/development.